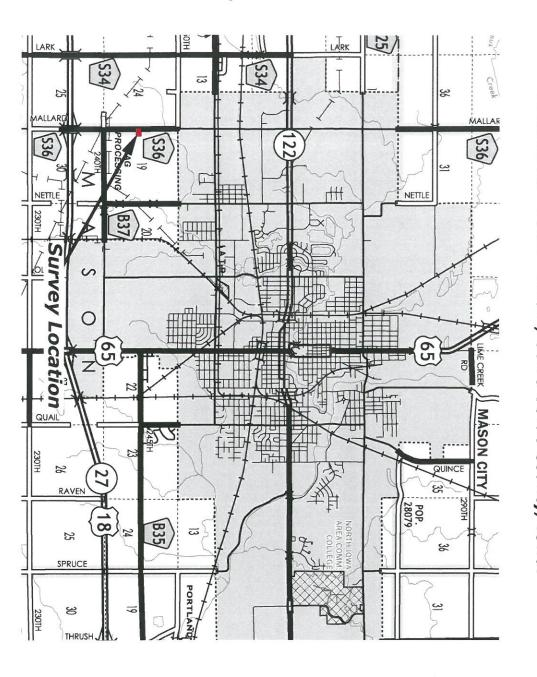


# Proprietor: Section: Prepared by & Returned to: Mark D. McClenathan, PLS Aliquot Part: County: ownship: Cerro Gordo Suzanne 10 East Main Street, New Hampton IA 50659 **T96N** Fr'I NW Index Legend N Hofstrand WS 24510

Retracement Plat of Survey

Requested By: Suzanne Hofstrand

# Retracement of Section 19 Parcel A, in the **796N** -Fr'I NW 1/4 as R20W, recorded in Documment #02-10127, Cerro Gordo County, Iowa SW 1/4 of



Map Not to Scale

Map Courtesy of the Iowa Department of Transportation

http://www.iowadot.gov/maps/

Basis of Bearing:
The Coordinate Basis for this survey and the subsequent Basis of Bearing is the Iowa State Plane Coordinate System North Zone (1401) Horizontal Control NAD 83 (1996), Vertical Control NAVD88 (Geoid 96C) Control was acquired by localizing into the Cerro Gordo County GPS Control System utilizing Points 131, 132, 133, 140, 141, 142, 145, 146, 147 and projected from Point 141.

Scale factor 1.00007348 applied.

 $\eta = 3,873,452.634'$ = 5,000,848.773'

Notes: Sheet 2 for Retracement Details.

See

(0.00')

Recorded

Dimension

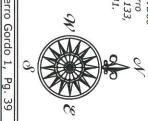
MDM Project



# Surveying

10 East Main Street New Hampton IA 50659 641-394-2725

www.hrsurveying.com 2206 East Bremer Avenue Waverly IA 50677 319-483-5187



XTC, TTC, OTC, OTC = Xea, Yellow, Orange, blue Plastic C	スプロ, イブロ, ロブ
C BDC - Bod Vollow Orange Blue Blackie C	מחל עחל כח
= Survey Boundary Line	
= Fd. T-Bar w/Stainless Steel Cap PLS 13	•
= Placed Cut "X"	×
= Set 5/8"Ø Rebar w/BPC PLS 24510	0
= Section Corner Found	<b></b>
LEGEND	

I hereby certify that this land surveying document was prepared and the related survey work was performed by me or under my direct personal supervision and that I am a duly licensed Land Surveyor under the laws of the State of Iowa.

-22-18

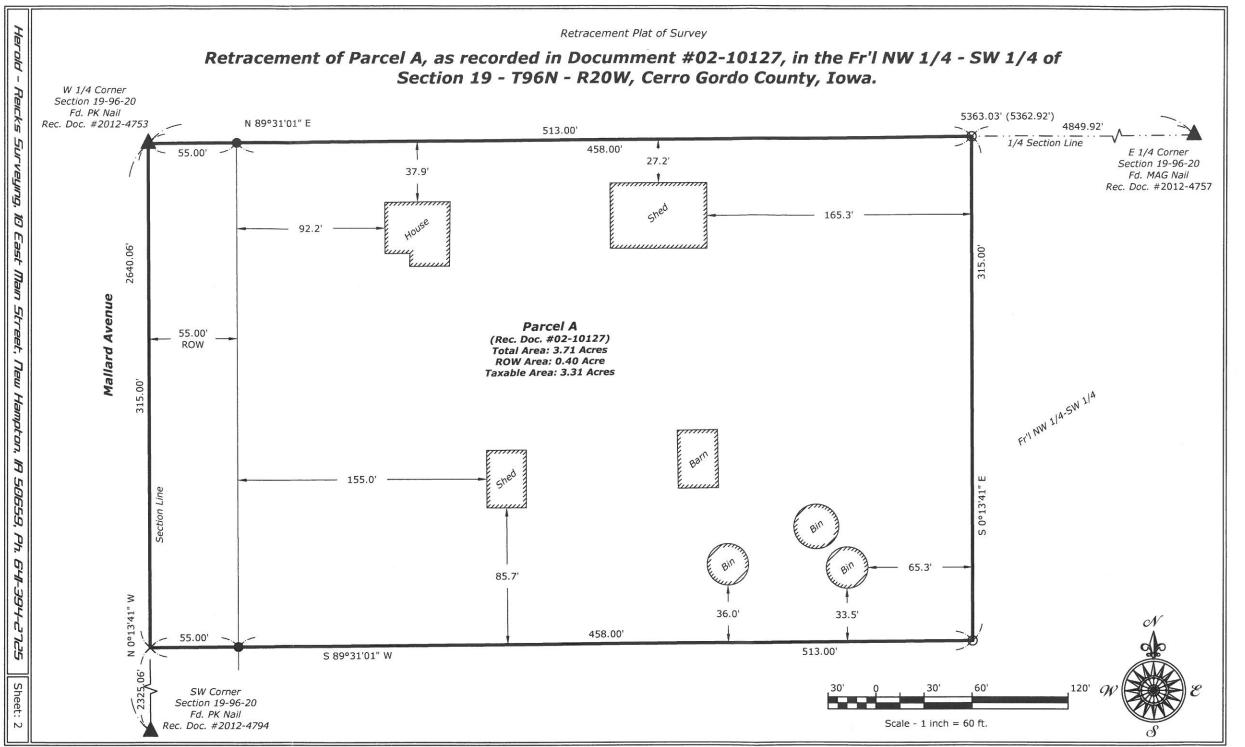
Date:

My license renewal date is December 31, 2019 Sheets covered by this seal: 1-2

Mark

MdClenathan

License number 24510



## Suzanne Hofstrand 15471 Mallard Avenue Figure 1

Looking at the separation distance between the two eastern grain bins



June 27, 2018, J. Robbins