Proprietor: Schmidt Livestock, Inc.

Requested By: Dorian Goll

Aliquot Part: NW1/4 - NE1/4

Number: 2020-134 BK: 2020 PG: 134

Recorded: 1/7/2020 at 1:44:00.0 PM

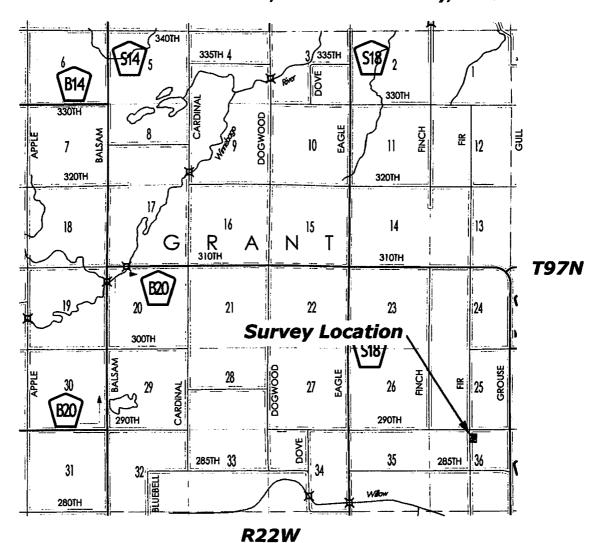
County Recording Fee: \$17.00 lowa E-Filing Fee: \$3.00 Combined Fee: \$20.00

**Revenue Tax:** 

**COLLEEN PEARCE, RECORDER** Cerro Gordo County, Iowa

Plat of Survey

## Parcel B in the NW 1/4 - NE 1/4 of Section 36 - T97N - R22W, Cerro Gordo County, Iowa.



Basis of Bearing:
The Coordinate Basis for this survey and the subsequent Basis of Bearing is the Iowa State Plane Coordinate System North Zone (1401) Horizontal Control NAD 83 (1996), Vertical Control NAVD88 (Geoid12A) Control was acquired by localizing into the Cerro Gordo County GPS Control System utilizing Points 5, 11, 16, 50, 149, 150, 151, 152, 164, 165 and projecting from Point #151
Scale factor 1.00006385498 applied.
Projection Point:
Northing = 3,905,367.28'
Easting = 4,936,614.96'

Notes: See Sheet 1 for Location Map. See Sheet 2 for Survey Details. See Sheet 3 for Legal Description.



<u>Map Not to Scale</u>

Map Courtesy of the Iowa Department of Transportation
http://www.iowadot.gov/maps/

LECEND

LEGEND	
	= Section Corner Found
0	= Set 5/8"Ø Rebar w/BPC PLS 24510
•	= Fd. 5/8"Ø Rebar w/YPC PLS 8656
	== = Survey Boundary Line
RPC,YPC,OP	C,BPC = Red, Yellow, Orange, Blue Plastic Cap
SSC	= Stainless Steel Cap
(0.00')	= Recorded Dimension

Survey was completed on December 17, 2019. FB: CG-1A, Pgs. 1-2



Herold-Reicks

Waverly 319-483-5187 www.hrsurveying.com

641-231-8092



MJR Project Number: 2019-367 Sheet: 1 I hereby certify that this land surveying document was prepared and the related survey work was performed by me or under my direct personal supervision and that I am a duly licensed Land Surveyor under the laws of the State of Iowa.

1-7-20

Mark D. McClenathan

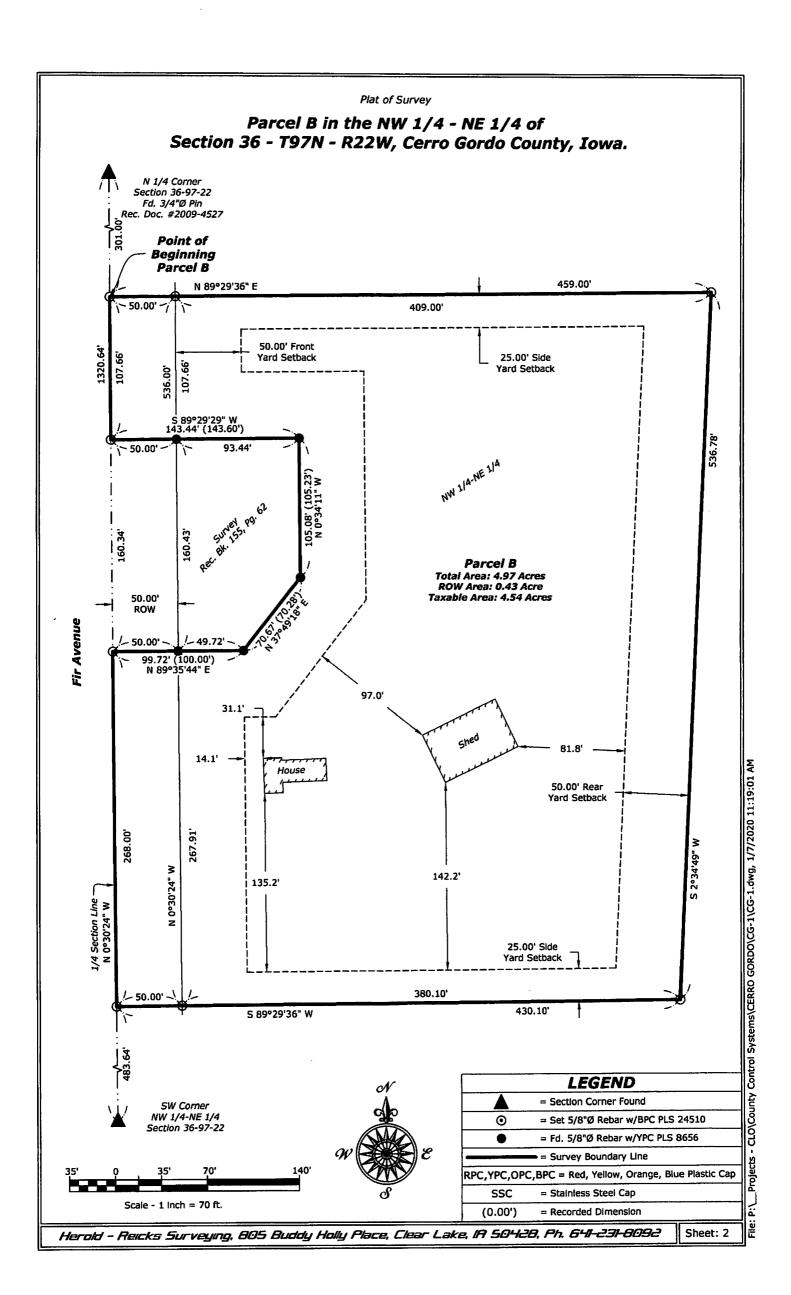
Date:

License number 24510

My license renewal date is December 31, 2021.

Sheets covered by this seal: 1-3

Systems\CERRO GORDO\CG-1\CG-1.dwg, 1/7/2020 11:18:55 AM **Projects** 



## Parcel B in the NW 1/4 - NE 1/4 of Section 36 - T97N - R22W, Cerro Gordo County, Iowa.

## Legal Description:

**Parcel B** in the Northwest Quarter of the Northeast Quarter of Section 36, Township 97 North, Range 22 West of the 5th P.M., Cerro Gordo County, Iowa, and more particularly described as follows:

Commencing at the North Quarter Corner of said Section;

Thence **South 00°30'24" East, 301.00 feet** along the West Line of said Quarter-Quarter Section to the Point of Beginning;

Thence North 89°29'36" East, 459.00 feet;

Thence South 02°34'49" West, 536.78 feet;

Thence South 89°29'36" West, 430.10 feet to the West Line of said Quarter-Quarter Section;

Thence **North 00°30'24" West, 268.00 feet** along said West Line to the Southwest Corner of a Survey and Plat, as recorded in Book 155, Page 62, on file in the Cerro Gordo County Recorder's Office, Mason City, Iowa;

Thence North 89°35'44" East, 99.72 feet;

Thence North 37°49'18" East, 70.67 feet;

Thence North 00°34'11" West, 105.08 feet;

Thence **South 89°29'29" West, 143.44 feet** all along said Survey and Plat to the West Line of said Quarter-Quarter Section;

Thence North 00°30'24" West, 107.66 feet along said West Line to the Point of Beginning.

Containing **4.97 Acres**, including 0.43 Acre of Fir Avenue Right-of-Way, subject to any easements recorded or unrecorded.

P:\\_Projects - CLO\County Control Systems\CERRO GORDO\CG-1\CG-1.dwg, 1/7/2020 11:19:04 AIN

Note: The Bearings and Distances indicated in this Legal Description are to the Monuments "Found or Set" as indicated on the attached "Plat of Survey" and the calls along the courses in this Description are to those Monuments as indicated.

And Reference is hereby made to the Recorded Documents as indicated on this Plat of Survey.

用品的表示用。而是\$P\$1910年的是本种,都被自由的和自由的\$P\$112的。 

The separate of the place of the property of

ુક્ષ્મ રાજસ્કૃત્<del>ય ફ</del>ર્ણના કેરણ ार र के हिन्दे हैं है है है है है है महिन्देश एक्ट्रेस केने उन्होंने के लिए महिन्दे कर करते. इन्हों के स्थान क

(1914年)(大学)(1915年) (1915年) (1

LIFE TESTA TERMINATURA (CARACTERIA)

कार हुन्यों भेरी कार्य में दिव का राजा है उन्हों हुने कि है जिल्हा के प्रतान के प्रतान के प्रतान के प्रतान का क ાકારો માં કે માર્જિકો ફેફ્રોલા કાલકાંજ કેફ્રુલાથાકે છાના ભાગાંથી ખેતા હોવા છે. કાર ફ્રાફ્સાંગ કે ઉપયોગ માટે કોઈપોનાજે

(A) P. K. M. MATER TO THE CONTROL (A) THE CONTROL OF THE CONTROL

এছ ক্ষেত্ৰ ক্লেমি হৈ ছিল্ল ক্লেমি ইন্তৰ্ভ কলা মানুহৰ

તાલમાં સાફ્રોલિકોનો કોર્કોનો તાલુકાને કેરા મહુજ પ્રત્યાન તે પ્રતાનો સામ્યુક્તિને લોમાં પ્રાપ્યાન સાફ્રોનો માને જ

रिक्षा के दिस्सिक्षित है के कहा है है जिस्से ।


ा । या न अने अब लेक्क्सिक द्वारा अनकेंद्री कार अल्ड । एक्स अब कि लेक्स अनकार मन्त्र अने के कार को केन्द्री बहार

ાલેલી અંતર્ભાષ્ટ્ર કુંકારા વેલીકે વિધાવાનો કહ્યું જાય મહત્વ હતા. અને માના વાત તેવાનો અને અમદ નેવાનવાર લાઈની હતો કાનમાને

राम्यकारम् वर्षा गामहरूकार्यकृत्यः ।

ાં ભારત કર્યા છે. આ પ્રાથમિક અને કાર્યા કરાવા કરવા છે. આ પાતા કર્યો વાલું લેક વર્ષા માતા લાક અને અને માતા કર્ય ત્રામાં આ સામેક જ પ્રાથમિક સમાના કર્યા હતા. આ પ્રાથમિક માતા કર્યો માલું લેક વર્ષા માતા સામે અને માતા માતા પ્રાથ

र्यप्र एम के बेहर है हिस्सेहरू अन्य है होता है जिस है जिस अवदान कर है जो है ज



## Roger Schmidt/Schmidt Livestock, Inc. 19861 Fir Avenue Figure 1

Looking at the existing house



January 14, 2020, J Robbins

Figure 2
Looking at the existing machine shed



January 14, 2020, J Robbins