LOCATION
PARCEL 'A' PART OF NE 1/4 NE 1/4
S34-T97N-R19W OF THE 5TH P.M.,
CERRO GORDO COUNTY, IOWA PROPRIETOR RICHARD G. MOOREHEAD JEANNE RAE MOOREHEAD SURVEY REQUESTED BY JEANNE MOOREHEAD JEANNE MOOREHEAD
SURVEYOR COMPANY
STARK SURVEYING INC.
1622 S. TAFT AVE.
MASON CITY, 10WA. 50401
PHONE: 641-423-7947
RETURN TO:
BENJAMIN STARK
1622 S. TAFT AVE.
MASON CITY, 10WA. 50401 7.00 de Doc. #: 2019-7359

12/20/2019 08:58 AM Type: ISUR Pages: 1 R: \$5.00 - Tf: \$0.00 - M: \$1.00 - Tc: \$1 - N: \$0

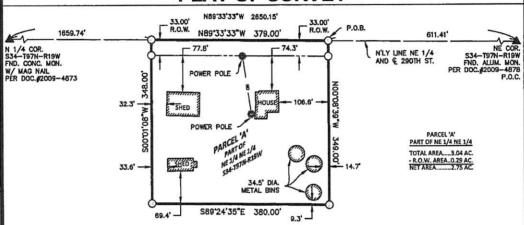
Pymt: Check

Colleen Pearce, Cerro Gordo County Recorder

I TALAK DIKA TANGA DIRA HILA KARAN DARA HIKA KARA DARI LA KARAN KARA HIKA KARA KARA DARI KARAN DARI DA DA DARI KARAMAN PARA

And





DESCRIPTION

A PARCEL OF LAND DESIGNATED AS PARCEL 'A' IN THE NORTHEAST QUARTER (NE 1/4) OF THE NORTHEAST QUARTER (NE 1/4) OF SECTION 34-T97N-R19W OF THE 5TH P.M. CERRO GORDO COUNTY, IOWA MORE PARTICULARLY DESCRIBED AS FOLLOWS:

COMMENCING (P.O.C.) AT THE NORTHEAST CORNER (NE COR.) OF SAID SECTION THIRTY-FOUR (34);

THENCE ON AN IOWA ZONE TWO (2) REGIONAL COORDINATE SYSTEM BEARING OF N89*33*33"W 611.41 FEET ALONG THE NORTHERLY LINE OF THE NORTHEAST QUARTER (NE 1/4) OF SAID SECTION THIRTY-FOUR (34) TO THE POINT OF BEGINNING (P.O.B.);

THENCE CONTINUING ALONG SAID NORTHERLY LINE N89°33'33"W 379.00 FEET;

THENCE S00°01'08"W 348.00 FEET:

THENCE S89°24'35"E 380.00 FEET;

1:

THENCE NO0*08'39"W 349.00 FEET TO SAID NORTHERLY LINE AND THE POINT OF BEGINNING (P.O.B.).

SAID PARCEL 'A' CONTAINS 3.04 ACRES INCLUDING 0.29 ACRES IN PUBLIC ROAD RIGHT OF WAY (R.O.W.), AND IS SUBJECT TO ANY EASEMENTS WRITTEN OR

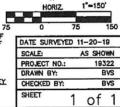
LEGEND


- △ SET SECTION CORNER AS NOTED (P.O.C.) POINT OF COMMENCEMENT
- SET 1/2" REBAR 24" LONG YPC 23709 (P.O.B.) POINT OF BEGINNING
- FOUND PINCH PIPE MONUMENT UNLESS NOTED
- FOUND SECTION CORNER AS NOTED
 - CUT 'X'

(0.00') RECORD MEASUREMENT

SURVEYOR'S NOTES: 77
IGRCS ZONE 2 IS THE BASIS OF BEARING FOR THE PURPOSE OF THIS SURVEY. THE HOUSE IS A TWO STORY WITH CONCRETE FOUNDATION. (65) LOT NUMBER

DOCUMENTS USED FOR THIS SURVEY CERTS: DOC.#2009-4878, DOC.#2009-4873 DEED: DOC.#9903545





I hereby certify that this land surveying document was prepared and the related survey work was performed by me or under my direct personal supervision and that I am a duly licensed Land Surveyor und the laws of the State of lowa.


Benjamin Stark

License number 23709

11-26-19 Date

Sheets covered by this seal: 1

STARK SURVEYING



Richard & Jeanne Moorehead 22863 290th Street Figure 1

Looking at the existing house



January 14, 2020, J. Robbins

Figure 2
Looking at the northwest machine shed



January 14, 2020, J. Robbins

Figure 3



January 14, 2020, J. Robbins

Figure 4Looking at the 3 existing grain bins



January 14, 2020, J. Robbins

Figure 5
Looking south along the east side lot line



January 14, 2020, J. Robbins