## Red Tail Ridge Subdivision Includes 7398 Grouse Avenue Figure 1

Looking at the existing house on Lot 1



August 20, 2019, J. Robbins

Figure 2
Looking at the existing west machine shed on Lot 1



August 20, 2019, J. Robbins

Figure 3
Looking at the existing shed on Lot 1



August 20, 2019, J. Robbins

Figure 4
Looking at the existing east machine shed on Lot 1



August 20, 2019, J. Robbins

Figure 5



August 20, 2019, J. Robbins

Figure 6
Looking at the existing machine shed on Lot 2



August 20, 2019, J. Robbins



Index Legend

Prepared by & Returned to: Mark D. McClenathan, PLS 24510

HRS, LLC - 805 Buddy Holly Place, Clear Lake IA 50428

County: Cerro Gordo

Section: 36

Township: T95N

Range: R22W

Aliquot Part: NE 1/4 - SE 1/4

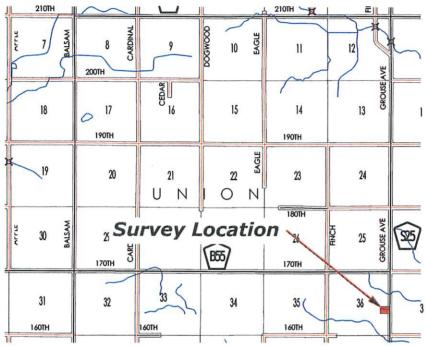
Proprietor: Kimberly A. Kramer, Trustee of the Kimberly

A. Kramer Revocable Trust

Requested By: Kim Kramer

#### Final Plat

# Red Tail Ridge, Cerro Gordo County, Iowa.



T95N

Date

Date

Date

**R22W** 

This Plat has been reviewed by the proper authorities. This Document as Presented Complies with all County and City Ordinances and Regulations.


#### Map Not to Scale

Map Courtesy of the Iowa Department of Transportation http://www.iowadot.gov/maps/

Basis of Bearing:
The Coordinate Basis for this survey and the subsequent Basis of Bearing is the Iowa State Plane Coordinate System North Zone (1401) Horizontal Control NAD 83 (2011), Vertical Control NAVD88 (Geoid 12A). Control was acquired by localizing into the Cerro Gordo County GPS Control System utilizing Points 30, 33, 38, 122, 123, 124, 135, 136, 166 and 168 and projected from Point 123. Scale factor 1.000088796 applied Projection Point:

Northing = 3,841,569.63' Easting = 4,937,404.12'

See Sheet 3 for Legal Description.



Chairman, Planning & Zoning Commission

Chairmain, Board of Supervisors



LEGEND	
	= Section Corner Found
•	= Set 5/8"Ø Rebar w/BPC PLS 24510
<b>*</b>	= Set Bronze Survey Marker PLS 24510
•	= Fd. 2"Ø IDNR Aluminum Monument
	= Survey Boundary Line
RPC YPC OF	PC BPC = Red. Yellow, Orange, Blue Plastic Ca

(0.00')= Recorded Dimension

Survey was completed on July 24, 2019.

FB: CG 10A, Pgs.

MDM Project Number: 2019-332 Sheet: 1




Herold-Reicks Surveying

New Hampton 641-394-2725

Waverly 319-483-5187 www.hrsurveying.com

Clear Lake 641-231-8092



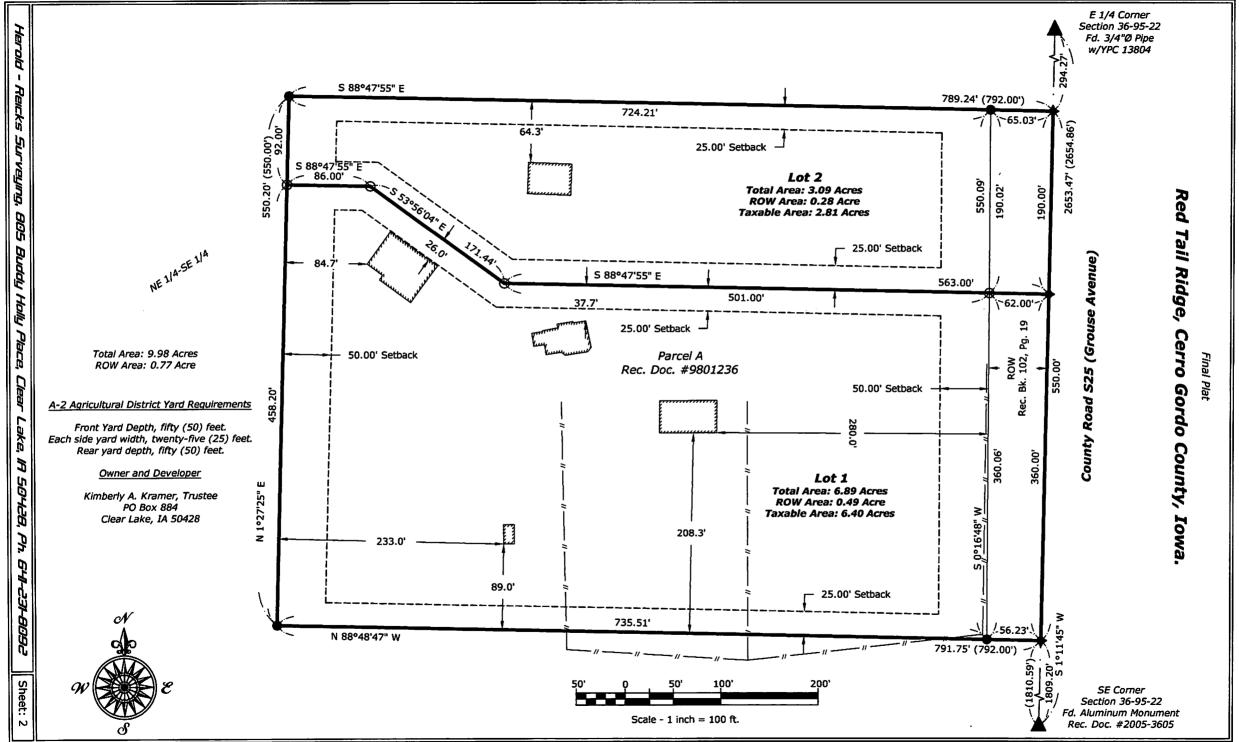
I hereby certify that this land surveying document was prepared and the related survey work was performed by me or under my direct personal supervision and that I am a duly licensed Land Surveyor under the laws of the State of Iowa.

> 8-2-19 Date:

Mark B. McClenathan

License number 24510 My license renewal date is December 31, 2019. Sheets covered by this seal: 1-3

Control Systems\CERRO GORDO\CG-10\CG-10.dwg, 8/2/2019 12:55:46 PM Projects - CLO\County



## Red Tail Ridge, Cerro Gordo County, Iowa.

#### **Legal Description:**

**Red Tail Ridge, Cerro Gordo County, Iowa** in the Northeast Quarter of the Southeast Quarter of Section 36, Township 95 North, Range 22 West of the 5th P.M., Cerro Gordo County, Iowa, and more particularly described as follows:

Commencing at the East Quarter Corner of said Section;

Thence **South 01°11'45" West, 294.27 feet** along the East Line of said Quarter-Quarter Section to the Northeast Corner of Parcel A, as recorded in Document #9801236, on file in the Cerro Gordo County Recorder's Office, Mason City, Iowa, and the Point of Beginning;

Thence continuing **South 01°11'45" West, 550.00 feet** along said East Line to the Southeast Corner of said Parcel A;

Thence **North 88°48'47" West, 791.75 feet** along the South Line of said Parcel A to the Southwest Corner thereof;

Thence **North 01°27'25" East, 550.20 feet** along the West Line of said Parcel A to the Northwest Corner thereof;

Thence **South 88°47'55" East, 789.24 feet** along the North Line of said Parcel A to the Point of Beginning.

Containing **9.98 Acres**, including 0.77 Acre of County Road S25 (Grouse Avenue) Right-of-Way, subject to any easements recorded or unrecorded.

cts - CLO\County Control Systems\CERRO GORDO\CG-10\CG-10.dwg, 8/2/2019 12:55:56 PM

Note: The Bearings and Distances indicated in this Legal Description are to the Monuments "Found or Set" as indicated on the attached "Plat of Survey" and the calls along the courses in this Description are to those Monuments as indicated.