Randy & Wendy Whitehurst 6959 220th Street

Figure 1

Looking at the added land to the south



August 20, 2019, J. Robbins

Figure 2
Looking at the added land to the west



August 20, 2019, J. Robbins

Figure 3
Looking at the existing house



August 20, 2019, J. Robbins

Figure 4
Looking at the hoop building south of the house




August 20, 2019, J. Robbins

Figure 5

Looking at the separation distance between the hoop building and the house



August 20, 2019, J. Robbins



| RETRAC | CEMENT PLAT OF SURVEY |
|-------------------|---|
| LOCATION | COUNTY: CERRO GORDO ALIQUOT PART: NE I/4 NE I/4 SECTION: I TOWNSHIP: T95N RANGE: R22W |
| PROPRIETOR | BARKEMA TRUST |
| REQUESTED BY | MATHEW BERRY |
| SURVEYOR | KENNETH D. STARK |
| SURVEY COMPANY | STARK SURVEYING |
| PHONE NUMBER | 641-423-7947 |
| RETURN TO: | STARK SURVEYING 1622 SOUTH TAFT AVENUE MASON CITY, IA. 50401 |

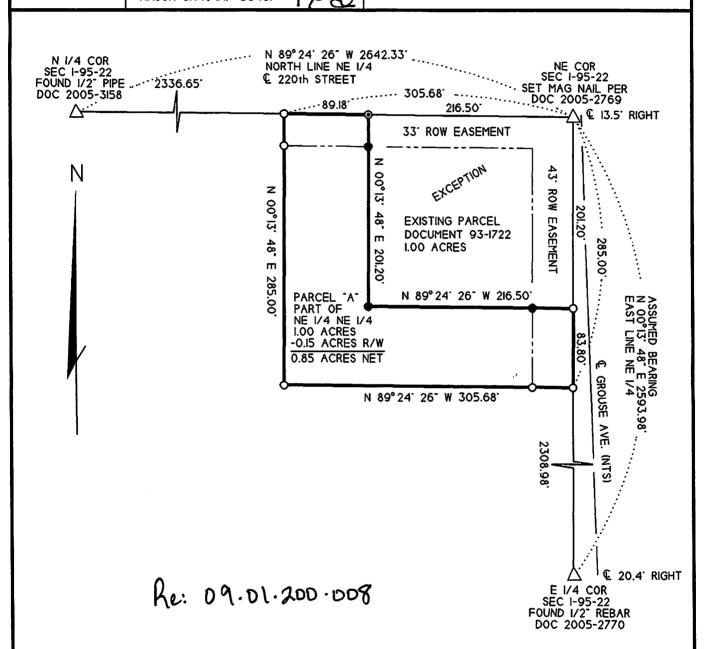
Doc. #: 2019-2820

Type: ISUR Pages: 3 06/06/2019 08:25 AM R: \$15.00 - Tf: \$0.00 - M: \$1.00 - Tc: \$1 - N: \$0

Pymt: Check

Colleen Pearce, Cerro Gordo County Recorder






***** DESCRIPTION ****

A PARCEL OF LAND DESIGNATED AS PARCEL "A", LOCATED IN PART OF THE NORTHEAST FRACTIONAL QUARTER (NE FRL 1/4) OF SECTION 1, TOWNSHIP 95 NORTH, RANGE 22 WEST OF THE 5th P.M., CERRO GORDO COUNTY, IOWA DESCRIBED AS:

THE NORTH 285.00 FEET OF THE EAST 305.68 FEET OF THE NORTHEAST FRACTIONAL QUARTER (NE FRL 1/4) OF SECTION 1, TOWNSHIP 95 NORTH, RANGE 22 WEST OF THE 5th P.M., CERRO GORDO COUNTY, IOWA EXCEPT THE NORTH 201.20 FEET OF THE EAST 216.50 FEET THEREOF. SAID PARCEL "A" CONTAINS 1.00 ACRES, INCLUDING 0.15 ACRES IN PUBLIC RIGHT-OF-WAY EASEMENT AND IS SUBJECT TO ANY OTHER EASEMENTS, RECORDED OR OTHERWISE.



A - SECTION CORNER AS NOTED

- FOUND 1/2" PIPE YPC 3988

FOUND 60d NAIL/RIBBON
 SET 1/2" REBAR YPC 10898

O - SET I/2" REBAR YPC IO YPC - YELLOW PLASTIC CAP

POB - POINT OF BEGINNING (OO) - RECORD DIMENSION



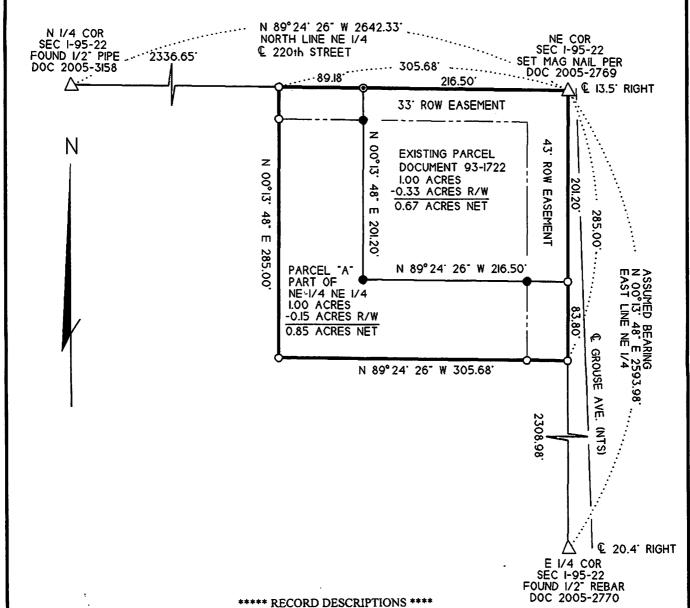
I HEREBY CERTIFY THAT THIS LAND SURVEYING DOCUMENT WAS PREPARED AND THE RELATED SURVEY WORK WAS PER FORMED BY ME OR LINDER MY PERSONAL SUPERVISION AND THAT I AM A DULY LICENSED LAND SURVEYOR UNDER THE LAYS OF THE STADE OF YOUR LAYS OF THE YOUR LAYS OF

KENNETH D. STARK DATE

LICENSE NUMBER 10888

MY LICENSE RENEWAL DATE IS DECEMBER 3L 2018
PAGES OR SHEETS COVERED BY THIS SEAL: [

| RETRACEMENT PLAT OF SURVEY | | |
|----------------------------|---|--|
| LOCATION | COUNTY: CERRO GORDO ALIQUOT PART: NE I/4 NE I/4 SECTION: I TOWNSHIP: T95N RANGE: R22W | |
| PROPRIETOR | RANDY WHITEHURST | |
| REQUESTED BY | MATHEW BERRY | |
| SURVEYOR | KENNETH D. STARK | |
| SURVEY COMPANY | STARK SURVEYING | |
| PHONE NUMBER | 641-423-7947 | |
| RETURN TO: | STARK SURVEYING 1622 SOUTH TAFT AVENUE MASON CITY, IA. 50401 | |



***** RECORD DESCRIPTIONS ****

THE NORTH 201.20 FEET OF THE EAST 216.50 FEET OF THE NORTHEAST FRACTIONAL QUARTER (NE FRL 1/4) OF SECTION 1, TOWNSHIP 95 NORTH, RANGE 22 WEST OF THE 5th P.M., (CERRO GORDO COUNTY) IOWA CONTAINING 1.00 ACRES, (INCLUDING 0.33 ACRES IN PUBLIC RIGHT-OF-WAY EASEMENT), SUBJECT TO EASEMENTS OF RECORD.

AND

A PARCEL OF LAND DESIGNATED AS PARCEL "A", LOCATED IN PART OF THE NORTHEAST FRACTIONAL QUARTER (NE FRL 1/4) OF SECTION 1, TOWNSHIP 95 NORTH, RANGE 22 WEST OF THE 5th P.M., CERRO GORDO COUNTY, IOWA DESCRIBED AS:

THE NORTH 285.00 FEET OF THE EAST 305.68 FEET OF THE NORTHEAST FRACTIONAL QUARTER (NE FRL 1/4) OF SECTION 1, TOWNSHIP 95 NORTH, RANGE 22 WEST OF THE 5th P.M., CERRO GORDO COUNTY, IOWA EXCEPT THE NORTH 201.20 FEET OF THE EAST 216.50 FEET THEREOF. SAID PARCEL "A" CONTAINS 1.00 ACRES, INCLUDING 0.15 ACRES IN PUBLIC RIGHT-OF-WAY EASEMENT AND IS SUBJECT TO ANY OTHER EASEMENTS, RECORDED OR OTHERWISE.

TOTAL AREA OF COMBINED DESCRIPTIONS IS 2.00 ACRES, INCLUDING 0.48 ACRES IN PUBLIC RIGHT-OF-WAY EASEMENT AND IS SUBJECT TO ANY OTHER EASEMENTS RECORDED OR OTHERWISE.

SHEET I of 2

