Lyle Miller 5946 100th Street

Figure 1



October 31, 2018, J. Robbins




Figure 3
Looking east along the front lot line



October 31, 2018, J. Robbins

Figure 4

Looking at the separation distance between the house and nearby shed



Figure 5
Looking at the separation distance between the shed and detached garage



October 31, 2018, J. Robbins

Figure 6
Looking at the separation distance between the east grain bins



Looking at the separation distance between the north grain bins

Figure 7
Looking at the separation distance between the north grain bins

TOWNSHIP

RANGE 22

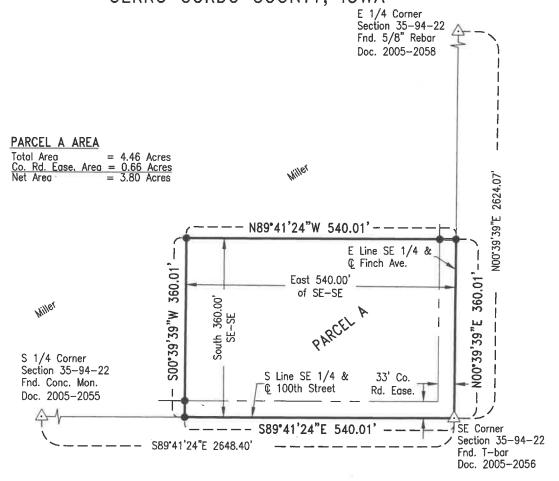
Survey Date: 09/01/2018

Survey Requested by: Lyle Miller Owner: Lyle and Olive Miller

The East Line of the SE 1/4 is assumed to bear N00°39'39"E for the purpose of this survey.

Prepared by John William Waddingham, 1362 155th Street, Hampton, Iowa 50441 - 641-456-4037

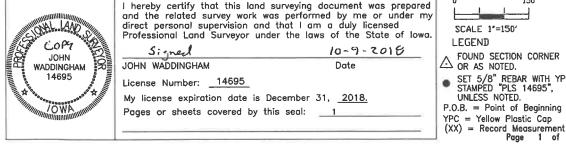
PLAT OF SURVEY PARCEL A IN SE 1/4 OF SE 1/4, SECTION 35-T94N-R22W CERRO GORDO COUNTY, IOWA



DESCRIPTION: Parcel A

The East 540.00 feet of the South 360.00 feet of the Southeast Quarter (SE $\frac{1}{4}$) of the Southeast Quarter (SE $\frac{1}{4}$) of Section Thirty-five (35), Township Ninety-four (94) North, Range Twenty-two (22) West of the Fifth Principal Meridian, Cerro Gordo County, Iowa.

Said Parcel A contains 4.46 acres more or less including 0.66 acres of county road easement across the South and East 33 feet thereof and subject to other recorded and unrecorded easements, restrictions and servitudes, if any.



150 SCALE 1"=150" FOUND SECTION CORNER OR AS NOTED. SET 5/8" REBAR WITH YPC STAMPED "PLS 14695", UNLESS NOTED. P.O.B. = Point of Beginning YPC = Yellow Plastic Cap

Page

SITE PLAN MAP PARCEL A IN SE 1/4 OF SE 1/4, SECTION 35-T94N-R22W CERRO GORDO COUNTY, IOWA



Map Date: 10/09/2018

Map Prepared by: John Waddingham, PLS

Owner: Lyle and Olive Miller

Note: Building locations and sizes approximated by interpretation of 2017 aerial photo.

DESCRIPTION: Parcel A

The East 540.00 feet of the South 360.00 feet of the Southeast Quarter (SE $\frac{1}{4}$) of the Southeast Quarter (SE $\frac{1}{4}$) of Section Thirty-five (35), Township Ninety-four (94) North, Range Twenty-two (22) West of the Fifth Principal Meridian, Cerro Gordo County, lowa.

Said Parcel A contains 4.46 acres more or less including 0.66 acres of county road easement across the South and East 33 feet thereof and subject to other recorded and unrecorded easements, restrictions and servitudes, if any.

SCALE 1"=100' LEGEND

FOUND SECTION CORNER OR AS NOTED.

SET 5/8" REBAR WITH YPC STAMPED "PLS 14695", UNLESS NOTED.
P.O.B. = Point of Beginning

YPC = Yellow Plastic Cap(XX) = Record Measurement

