Lee Ann Rawson 1520 Jonquil Avenue Figure 1

Looking at the 6.17 acre "homestead" Parcel A requested to be rezoned to A-1 Agricultural



February 14, 2019, J. Robbins

Figure 2
Looking at the 4-acre parcel to be combined with the homestead



February 14, 2019, J. Robbins

Figure 3

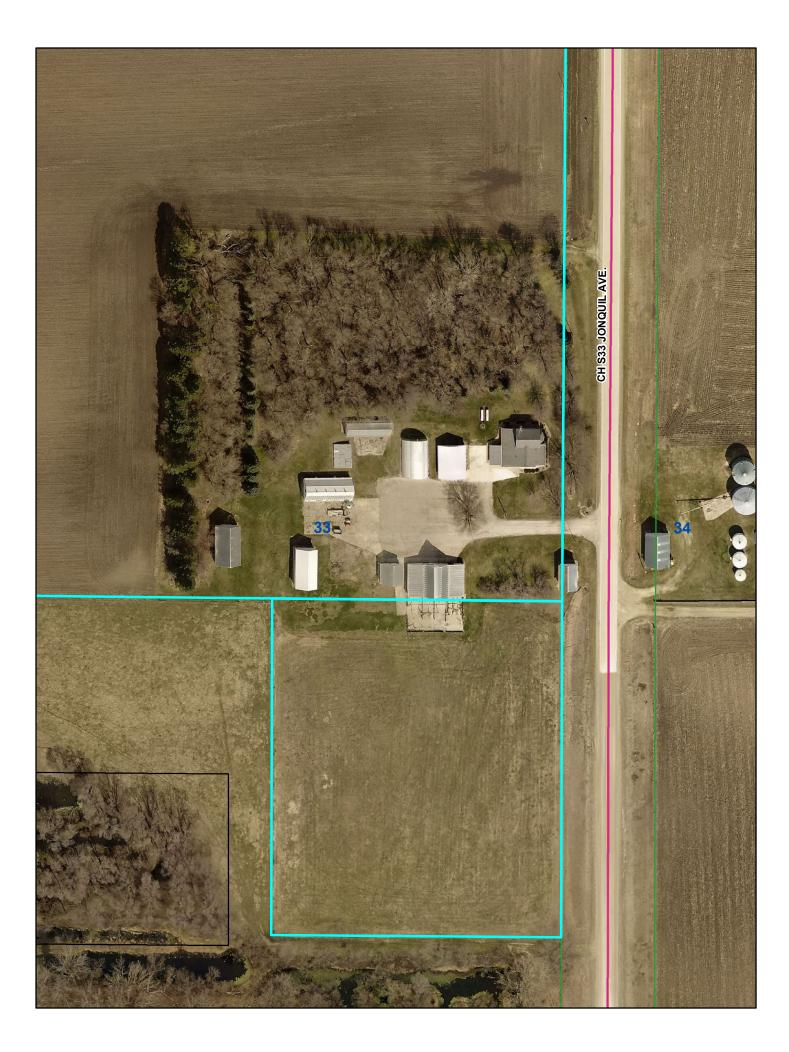


February 14, 2019, J. Robbins

Figure 4
Looking at the separation distance between the two easterly farm buildings



February 14, 2019, J. Robbins



Index Legend Prepared by & Returned to: Mark D. McClenathan, PLS 24510 HRS, LLC - 10 East Main Street, New Hampton IA 50659 County: Cerro Gordo Section: 33 Township: T94N Range: R21W Aliquot Part: SE 1/4 - NE 1/4 Proprietor: LeeAnn Rawson Requested By: LeeAnn Rawson

Doc. #: 2018-3748

Type: ISUR Pages: 2 07/02/2018 10:58 AM R: \$10.00 - Tf: \$0.00 - M: \$1.00 - Tc: \$1 - N: \$0

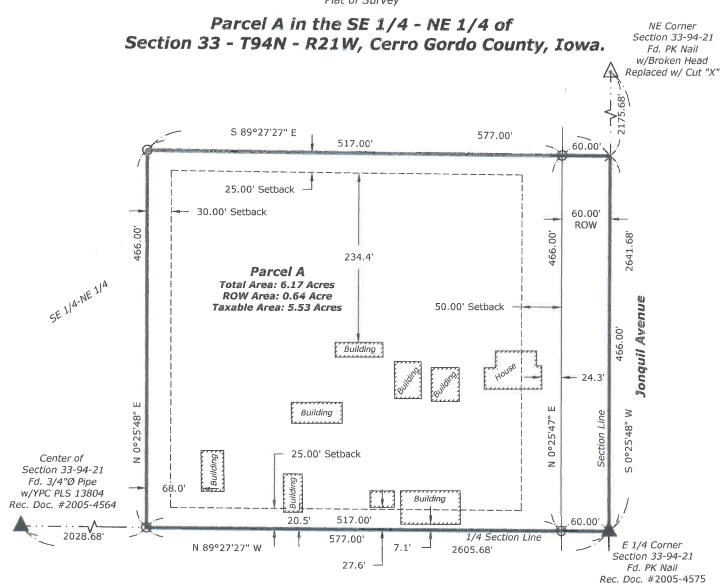
Pymt: Check

Colleen Pearce, Cerro Gordo County Recorder



And


Plat of Survey



Basis of Bearing:

The Coordinate Basis for this survey and the subsequent Basis of Bearing is the Iowa State Plane Coordinate System North Zone (1401) Horizontal Control NAD 83 (1996), Vertical Control NAVD88 (Geoid 96C) Control was acquired by localizing into the Cerro Gordo County GPS Control System utilizing Points 105, 106, 107, 110, 111, 112, 119, 120 and 121 projected from Point 111.

Scale factor 1.00009342 applied. Projection Point: Northing = 3,809,654.730 Easting = 4,967,920.978



Scale - 1 inch = 120 ft.



LEGEND	
	= Section Corner Found
	= Section Corner Set
©	= Set 5/8"Ø Rebar w/BPC PLS 24510
×	= Placed Cut "X"
a	== Survey Boundary Line
RPC,YPC,OF	PC,BPC = Red, Yellow, Orange, Blue Plastic Cap
(0.00')	- Recorded Dimension

Survey was completed on April 6, 2018

FB: Cerro Gordo 1, 34-35 [LAJ] Project Number: 2018-044 | Sheet: 1


File: S:_C3D Projects\County Control Systems\CERRO GORDO\CG-15\CG-15.dwg, 6/28/2018 4:09:35 PM



Herold-Reicks Surveying

10 East Main Street New Hampton IA 50659 641-394-2725 2206 East Bremer Avenue Waverly IA 50677 319-483-5187

www.hrsurveying.com



I hereby certify that this land surveying document was prepared and the related survey work was performed by me or under my direct personal supervision and that I am a duly licensed Land Surveyor under the laws of the State of Iowa.

Mark D. McClenathan

Date:

License number 24510 My license renewal date is December 31, 2019.

Sheets covered by this seal: 1-2

Parcel A in the SE 1/4 - NE 1/4 of Section 33 - T94N - R21W, Cerro Gordo County, Iowa.

Legal Description:

Parcel A in the Southeast Quarter of the Northeast Quarter of Section 33, Township 94 North, Range 21 West of the 5th P.M., Cerro Gordo County, Iowa, and more particularly described as follows:

Beginning at the East Quarter Corner of said Section;

Thence North 89°27'27" West, 577.00 feet along the South Line of said Quarter-Quarter Section;

Thence North 00°25'48" East, 466.00 feet;

Thence South 89°27'27" East, 577.00 feet to the East Line of said Quarter-Quarter Section;

Thence South 00°25'48" West, 466.00 feet along said East Line to the Point of Beginning.

Containing **6.17 Acres**, including 0.64 Acre of Jonquil Avenue Right-of-Way, subject to any easements recorded or unrecorded.

