# Kent Pals/K&T Farms 3378 100<sup>th</sup> Street Figure 1

Looking at Parcel B from 100<sup>th</sup> Street



March 16, 2020, J. Robbins

Figure 2
Looking at the house



Figure 3
Looking at the two hog confinement buildings



March 16, 2020, J. Robbins

**Figure 4**Looking at the large machine shed



Figure 5
Looking at the small storage shed



March 16, 2020, J. Robbins

Figure 6
Looking at the farm access west of the building site



Figure 7
Looking at the farm access east of the building site



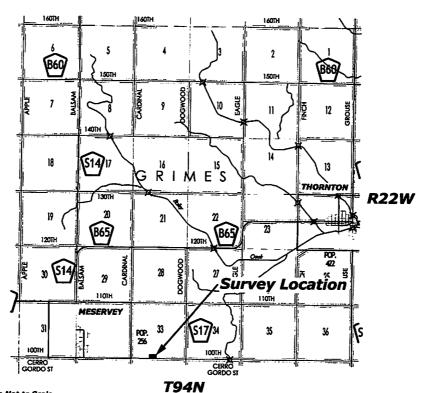


Index Legend Prepared by & Returned to: Mark D. McClenathan, PLS 24510 HRS, LLC - 805 Buddy Holly Place, Clear Lake IA 50428 Proprietor: K & T Farm Corp. Requested By: Kent Pals County: Cerro Gordo Section(s)-Township-Range: 33-T94N-R22W Aliquot Part(s): SE 1/4 - SW 1/4

Number: 2020-1204 BK: 2020 PG: 1204 Recorded: 3/9/2020 at 10:51:00.0 AM County Recording Fee: \$17.00 Iowa E-Filing Fee: \$3.00 Combined Fee: \$20.00 **Revenue Tax: COLLEEN PEARCE, RECORDER** Cerro Gordo County, Iowa

Plat of Survey

## Parcel A in the SE 1/4 - SW 1/4 of Section 33 - T94N - R22W, Cerro Gordo County, Iowa.



Map Not to Scale

Map Courtesy of the Iowa Department of Transportation

http://www.iowadot.gov/maps/

Basis of Bearing:
The Coordinate Basis for this survey and the subsequent
Basis of Bearing is the Iowa State Plane Coordinate Basis of Bearing is the Iowa State Plane Coordinate
System North Zone (1401) Horizontal Control NAD 83
(2011), Vertical Control NAVD88 (Geold 12A) Control was
acquired by localizing into the Cerro Gordo County GPS
Cortol System utilizing Points 38, 41, 44, 49, 107, 108,
1109, 110, 112, 168 and projected from Point 109.
Scale factor 1.000096997 applied.

Projection Point:
Northing = 3,809,935.30'
Easting = 4,937,400.70'

Notes: See Sheet 1 for Location Map. See Sheet 2 for Survey Details. See Sheet 3 for Legal Description.



	LEGEND
	= Section Corner Found
0	= Set 5/8"Ø Rebar w/BPC PLS 24510
	= Survey Boundary Line

RPC, YPC, OPC, BPC = Red, Yellow, Orange, Blue Plastic Cap

= Recorded Dimension

Survey was completed on February 24, 2020. FB: CG 14A, Pg.



Herold-Reicks Surveying

Waverly 319-483-5187 641-231-8092 www.hrsurveying.com

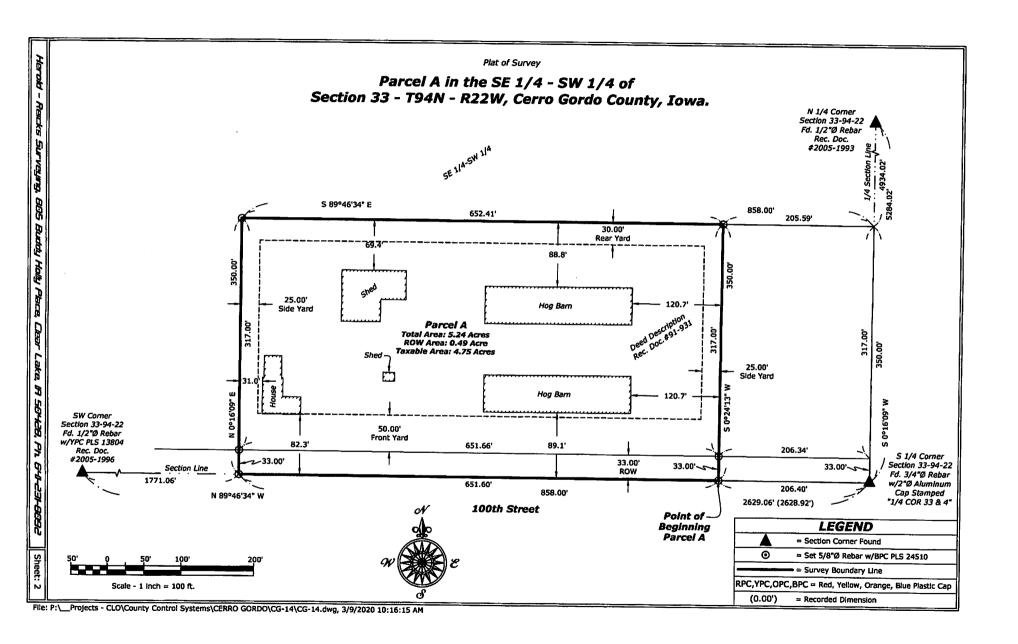


MBL Project Number: 2020-303 | Sheet: 1 I hereby certify that this land surveying document was prepared and the related survey work was performed by me or under my direct personal supervision and that I am a duly licensed Land Surveyor under the laws of the State of Iowa.

Mark D. McClenathan

License number 24510 My license renewal date is December 31, 2021. Sheets covered by this seal: 1-3

GORDO\CG-14\CG-14.dwg, 3/9/2020 10:16:07 AM 3-9-2020



# Parcel A in the SE 1/4 - SW 1/4 of Section 33 - T94N - R22W, Cerro Gordo County, Iowa.

#### Legal Description:

**Parcel A** in the Southeast Quarter of the Southwest Quarter of Section 33, Township 94 North, Range 22 West of the 5<sup>th</sup> P.M., Cerro Gordo County, Iowa, and more particularly described as follows:

Commencing at the South Quarter Corner of said Section;

Thence **North 89°46'34" West, 206.40 feet** along the South Line of said Quarter-Quarter Section to the Point of Beginning;

Thence continuing **North 89°46'34" West, 651.60 feet** along said South Line to the Southwest Corner of a Deed Description, as recorded in Document #99-931, on file in the Cerro Gordo County Recorder's Office, Mason City, Iowa;

Thence **North 00°16'09" East, 350.00 feet** along the West Line of said Deed Description to the Northwest Corner thereof;

Thence South 89°46'34" East, 652.41 feet along the North Line of said Deed Description;

Thence South 00°24'13" West, 350.00 feet to the Point of Beginning.

Containing **5.24 Acres**, including 0.49 Acre of 100th Street Right-of-Way, subject to any easements recorded or unrecorded.

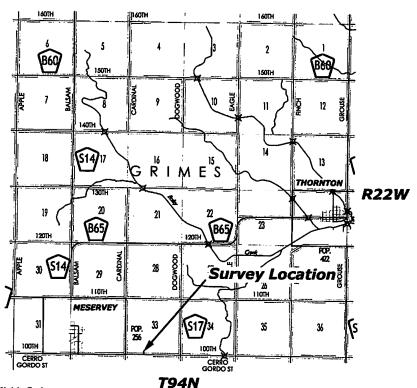
Projects - CLO\County Control Systems\CERRO GORDO\CG-14\CG-14.dwg, 3/9/2020 10:16:25 AM

Index Legend	_		
Prepared by & Returned to: Mark D. McClenathan, PLS 24510			
HRS, LLC - 805 Buddy Holly Place, Clear Lake IA 50428			
Proprietor: Kent L. Pais & Terri A. Pais			
Requested By: Kent Pals	_		
County: Cerro Gordo	_		
Section(s)-Township-Range: 33-T94N-R22W			
Aliquot Part(s): SE 1/4 - SW 1/4	_		

Number: 2020-1208 BK: 2020 PG: 1208 Recorded: 3/9/2020 at 12:15:00.0 PM County Recording Fee: \$17.00 Iowa E-Filing Fee: \$3.00 Combined Fee: \$20.00 **Revenue Tax: COLLEEN PEARCE, RECORDER** Cerro Gordo County, Iowa

Plat of Survey

### Parcel B in the SE 1/4 - SW 1/4 of Section 33 - T94N - R22W, Cerro Gordo County, Iowa.



Map Not to Scale

Map Courtesy of the Iowa Department of Transportation http://www.iowadot.gov/maps/

Basis of Bearing:
The Coordinate Basis for this survey and the subsequent
Basis of Bearing is the Iowa State Plane Coordinate
System North Zone (1401) Horzontal Control NAD 83 (2011), Vertical Control (AVDB8 (Geold 124) Control was acquired by localizing into the Cerro Gordo County GPS Control System utilizing Points 38, 41, 44, 49, 107, 108, 109, 110, 112, 168 and projected from Point 109. Scale factor 1.000/9897 applied.

Projection Point: Northing = 3,809,935.30' Easting = 4,937,400.70'

<u>Notes:</u> See Sheet 1 for Location Map. See Sheet 2 for Survey Details. See Sheet 3 for Legal Description.



<b>A</b>	= S
•	= S
•	= F
	_

LEGEND ection Corner Found

et 5/8"Ø Rebar w/BPC PLS 24510

d. 5/8\*Ø Rebar w/BPC PLS 24510

= Survey Boundary Line

RPC,YPC,OPC,BPC = Red, Yellow, Orange, Blue Plastic Cap

(0.00') = Recorded Dimension

Survey was completed on February 24, 2020. FB: CG 14A, Pg. 2

MBL Project Number: 2020-303 | Sheet: 1

I hereby certify that this land surveying document was prepared and the related survey work was performed by me opunder my direct personal supervision and that I am a duly licensed Land Surveyor yider the laws of the State of Iowa. 3-9-2020

Mark D. McClenashen

Date:

License number 24510

My license renewal date is December 31, 2021. Sheets covered by this seal: 1-3

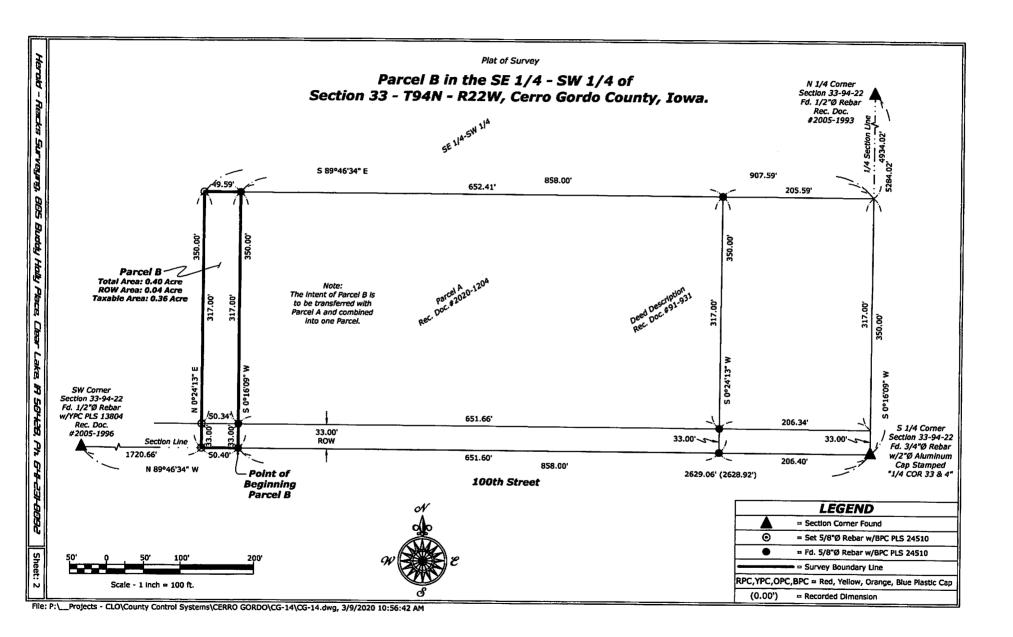
Herold-Reicks Surveying

641-394-2725 319-483-5187 www.hrsurveying.com

Clear Lake 641-231-8092



GORDO\CG-14\CG-14.dwg, 3/9/2020 10:56:35 AM



#### Plat of Survey

## Parcel B in the Southeast 1/4 - Southwest 1/4 of Section 33 - T94N - R22W, Cerro Gordo County, Iowa.

#### **Legal Description:**

**Parcel B** in the Southeast Quarter of the Southwest Quarter of Section 33, Township 94 North, Range 22 West of the  $5^{th}$  P.M., Cerro Gordo County, Iowa, and more particularly described as follows:

Commencing at the South Quarter Corner of said Section;

Thence **North 89°46'34" West, 858.00 feet** along the South Line of said Quarter-Quarter Section to the Southwest Corner of Parcel A, as recorded in Document #2020-1204, on file in the Cerro Gordo County Recorder's Office, Mason City, Iowa and the Point of Beginning;

Thence continuing North 89°46'34" West, 50.40 feet along said South Line;

Thence **North 00°24'13" East, 350.00 feet** to the Westerly Extension of the North Line of said Parcel A;

Thence **South 89°46'34" East, 49.59 feet** along said Westerly Extension to the Northwest Corner of said Parcel A;

Thence South 00°16'09" West, 350.00 feet along the West Line of sald Parcel A to the Point of Beginning.

Containing **0.40** Acres, including 0.04 Acre of 100th Street Right-of-Way, subject to any easements recorded or unrecorded.

- CLU\County Control Systems\CERRO GORDO\CG-14\CG-14.dwg, 3/9/;