APPLICATION FOR CHANGE OF ZONE CERRO GORDO COUNTY, IOWA

Name and Mailing Address of Appl	icant(s):	
RYAN BRAGET	DELDRES THOMPSON	MARK MUCLASATHAN
		805 Buppy Houry PL
CLEAR LANE 1A SOYZE	CEERE LAKE SOUZE	CLEAR LAKE /A SOYZ
Applicant(s) are the: Owner(s)	Contract Purchaser(s) of the prope	erty described.
Present zoning district of described	property is A-I	
Proposed zoning district for describ	ped propertyA - 3	2
Reasons for re-zoning:		A 1
COMBINE Two	NON-CONFORMING	PARLELS
To & GET A	NON-CONFORMING CONFORMING A-7	- PARCEL
Name and Addresses of the owner the property proposed to be chang	rs of all properties lying within five hun ed are as follows:	dred (500) feet of any part of
_		

An official survey by a Registered Land Surveyor is	attached.
This property is developed and a plat, developed shows the location of all buildings on the site along with	
This property is undeveloped and a rough draft or	schematic drawing of the area is attached.
Other information is also attached which may be p	pertinent to this request.
Filing fee attached. (\$200.00 – check made payab	le to Cerro Gordo County)
I (We) understand that this application cannot be with & Zoning Commission or Board of Supervisors once not	
I (We) understand that if this application is denied be covering the same property and additional property call from the date of this filing.	
I (We) grant to the Planning & Zoning staff, members of Supervisors permission to enter onto the described pro	
1-6-2 (Dated	Owner's Signature
_	Owner's Signature

Ryan Braget & Delores Thompsen 7687 290th Street

Figure 1

Looking at the existing house



January 8, 2021, J. Robbins

Figure 2



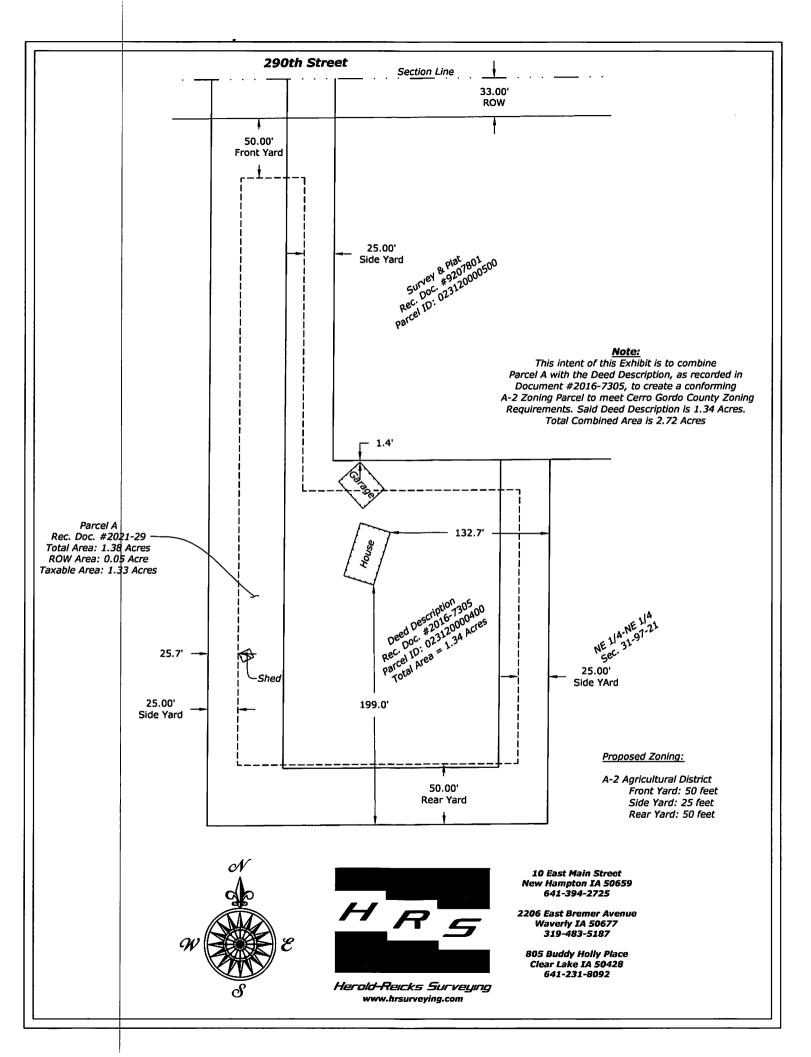
January 8, 2021, J. Robbins

Figure 3

Looking at the shed that will be added to the Braget property with the land transfer



January 8, 2021, J. Robbins



Index Legend	
Prepared by & Returned to: Mark D. McClenathan, PLS 24510	
HRS, LLC - 805 Buddy Holly Place, Clear Lake IA 50	428
Proprietor: Delares A. Thompson	
Requested By: Delores A. Thompson	
County: Cerro Gordo	
Section(s)-Township-Range: 31-T97N-R21W	·
Aliquot Part(s): NE 1/4 - NE 1/4	

Number: 2021-29 BK: 2021 PG: 29

Recorded: 1/4/2021 at 9:39:00.0 AM

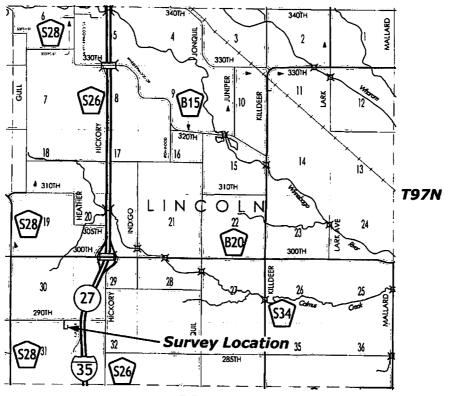
County Recording Fee: \$17.00 Iowa E-Filing Fee: \$3.00 Combined Fee: \$20.00

Revenue Tax:

AnnMarie Legler RECORDER Cerro Gordo County, Iowa

Plat of Survey

Parcel A in the NE 1/4 - NE 1/4 of Section 31 - T97N - R21W, Cerro Gordo County, Iowa.



R21W

Basis of Bearing:
The Coordinate Basis for this survey and the subsequent
Basis of Bearing is the Iowa State Plane Coordinate System
North Zone (1401) Horizontal Control NAD 83 (2011),
Vertical Control NAVD88 (Geoid 12A).

Control was acquired by localizing into the Cerro Gordo County GPS Control System utilizing Points 148, 149, 152, 153, 163 and 164 and projected from the cross of 148 - 164 & 149 - 163.

Scale factor 1.000062515 applied. Projection Point: Northing = 3,905,333.41' Easting = 4,960,758.71'

Notes: See Sheet 1 for Location Map. See Sheet 2 for Survey Details. See Sheet 3 for Legal Description. Map Not to Scale

Map Courtesy of the Iowa Department of Transportation

http://www.iowadot.gov/maps/

W OF E	*

LEGEND	
	= Section Corner Found
0	= Set 5/8"Ø Rebar w/BPC PLS 24510
•	= Fd. 1/2"Ø Rebar w/YPC PLS 10898
0	= Fd. 3/4"Ø Iron Pipe

= Survey Boundary Line RPC,YPC,OPC,BPC = Red, Yellow, Orange, Blue Plastic Cap = Recorded Dimension

Survey was completed on December 15, 2020. FB: CG 2A, Pg. 5

LAJ Project Number: 2020-401 | Sheet: 1

Herold-Reicks Surveying

641-394-2725 319-483-5187 www.hrsurveying.com

Clear Lake 641-231-8092



I hereby certify that this land surveying document was prepared and the related survey work was performed by me or under my direct personal supervision and that I am a duly licensed Land Surveyor independent laws of the State of Iowa.

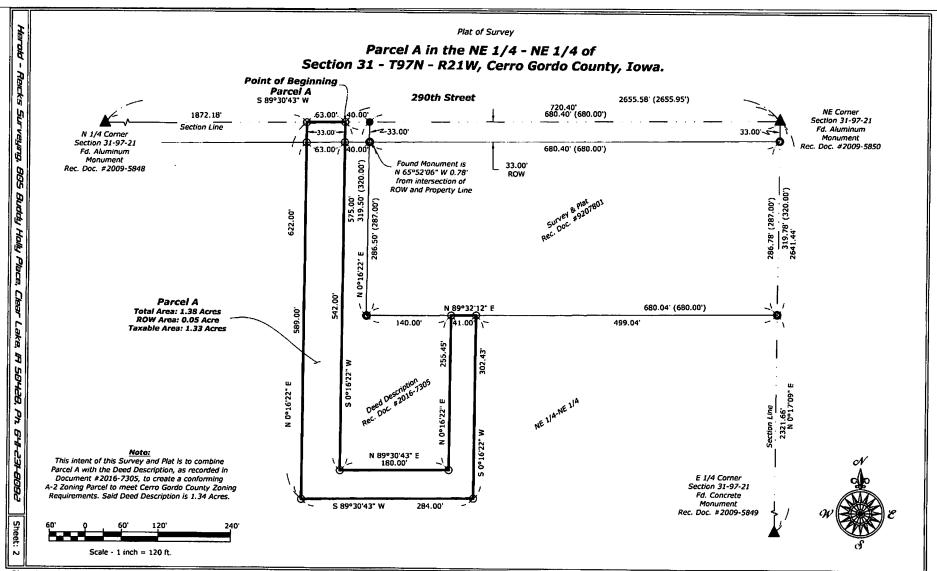
Mark D. McClenathan

(0.00')

License number 24510 My license renewal date is December 31, 2021. Sheets covered by this seal: 1-3

1-4-21

Date:



File: P:__Projects - CLO\County Control Systems\CERRO GORDO\CG-2\CG-2.dwg, 1/4/2021 6:53:12 AM

Parcel A in the NE 1/4 - NE 1/4 of Section 31 - T97N - R21W, Cerro Gordo County, Iowa.

Legal Description:

Parcel A in the Northeast Quarter of the Northeast Quarter of Section 31, Township 97 North, Range 21 West of the 5th P.M., Cerro Gordo County, Iowa, and more particularly described as follows:

Commencing at the Northeast Corner of said Section:

Thence **South 89°30'43" West, 720.40 feet** along the North Line of said Quarter-Quarter Section to the Northwest Corner of a Deed Description, as recorded in Document #2016-7305, on file in the Cerro Gordo County Recorder's Office, Mason City, Iowa and the Point of Beginning;

Thence **South 00°16'22" West, 575.00 feet** along the West Line of said Deed Description to the Southwest Corner thereof;

Thence **North 89°30'43" East, 180.00 feet** along the South Line of said Deed Description to the Southeast Corner thereof;

Thence **North 00°16'22" East, 255.45 feet** along the East Line of said Deed Description to the South Line of a Survey and Plat, as Recorded in Document #9207801, on file in the Cerro Gordo County Recorder's Office, Mason City, Iowa;

Thence North 89°32'12" East, 41.00 feet along said South Line;

Thence South 00°16'22" West, 302.43 feet;

Thence South 89°30'43" West, 284.00 feet:

Thence North 00°16'22" East, 622.00 feet to the North Line of the said Quarter-Quarter Section;

Thence North 89°30'43" East, 63.00 feet along said North Line to the Point of Beginning.

Containing 1.38 Acre(s), including 0.05 Acre(s) of 290th Street Right-of-Way, subject to any easements recorded or unrecorded.

- CLO\County Control Systems\CERRO GORDO\CG-2\CG-2.dwg, 1/4/2021 6:53:16 AM

