Beck First Subdivision David W. & Catherine S. Beck *Figure 1* Looking at the existing house



April 18, 2023, J. Robbins

Figure 2 Looking at the existing chicken coop



April 18, 2023, J. Robbins

Figure 3 Looking north along the west side lot line



April 18, 2023, J. Robbins

Figure 4 Looking south along the west side lot line



April 18, 2023, J. Robbins

Figure 5 Looking north along the west side lot line



April 18, 2023, J. Robbins

Figure 6 Looking south along the west side lot line



April 18, 2023, J. Robbins

Figure 7 Looking at the existing well



April 18, 2023, J. Robbins

Figure 8 Looking at the existing leech field



April 18, 2023, J. Robbins

JAMES J. LOCHER

HUGH H. SHEPARD (1876-1970)

ROBERT H. SHEPARD (1919-1989)

March 15, 2023

HAND DELIVERED

John Robbins Planning and Zoning Administrator Cerro Gordo County Courthouse Mason City, IA 50401

Re: Beck First Subdivision, Cerro Gordo County, Iowa

Dear Mr. Robbins:

Enclosed are the following documents relating to the Application of our clients David W. Beck and Catherine S. Beck for approval of this Plat:

- 1. Application for Final Plat (including Final Plat Checklist).
- 2. Original and fifteen copies of the Final Plat.
- 3. Our check in the amount of \$200.
- 4. Surveyor's Certificate.
- 5. Dedication of Plat.
- 6. Our Title Opinion.

7. Form of Treasurer's Certificate and current tax statement showing no unpaid taxes on the parcel which includes the Subdivision property. The County Treasurer is out of office until next week and no one else in the office could sign the Certificate. I expect to obtain this early next week and I will provide it to you at that time.

A final enclosure is a separate letter formally requesting waiver of the Preliminary Plat requirement.

Let me know if you need anything else.

Yours very truly,

LOCHER LAW FIRM

JJL:lrs Enclosures

BY James Jocher

cc: David W. Beck and Catherine S. Beck (By Email)

HUGH H. SHEPARD (1876-1970)

ROBERT H. SHEPARD (1919-1989)

March 15, 2023

HAND DELIVERED

Cerro Gordo County Board of Supervisors Cerro Gordo Planning and Zoning Cerro Gordo County Courthouse Mason City, IA 50401

Re: Beck First Subdivision, Cerro Gordo County, Iowa

Ladies and Gentlemen:

In behalf of my clients David W. Beck and Catherine S. Beck, I hereby request that you waive the preliminary plat requirement in connection with consideration of their Application for Approval of the Plat for this Subdivision.

Yours very truly,

LOCHER LAW FIRM

BY (Ames Jocher

JJL:lrs

cc: David W. Beck and Catherine S. Beck (By Email)

JAMES J. LOCHER



PLANNING AND ZONING Cerro Gordo County Courthouse

220 N Washington Ave Mason City, IA 50401-3254 John Robbins, Planning and Zoning Administrator Michelle Rush, Executive Assistant

(641) 421-3075 plz@cgcounty.org cgcounty.org/planning

APPLICATION FOR FINAL PLAT

The requirements of the subdivision regulations must be met. Any incomplete application or plat drawings will not be considered by the Planning & Zoning Commission.

Please submit the following materials for plat consideration:

- 1. Completed Application Form
- 2. Original drawing and fifteen (15) copies of the Final Plat (Black line)
- 3. One copy of "Dedication of Plat" and all Certificates
- 4. Certificate from County Engineer stating plans and specifications for the improvements are acceptable to him and those improvements have been completed.
- 5. In lieu of final completion of the minimum improvements before the plat is finally approved, the subdivider may post a bond or escrow in accordance with the Cerro Gordo County Subdivision regulations.
- 6. Completed Checklist
- 7. When agreed to by the Zoning Administrator, a letter requesting waiver of preliminary plat shall be attached to the final plat documents along with the \$200 filing fee to cover cost of processing

Subdivision application is hereby made on the following property generally located at: Near the City limits on County Road B-20 West off Highway 65.

And legally described as:

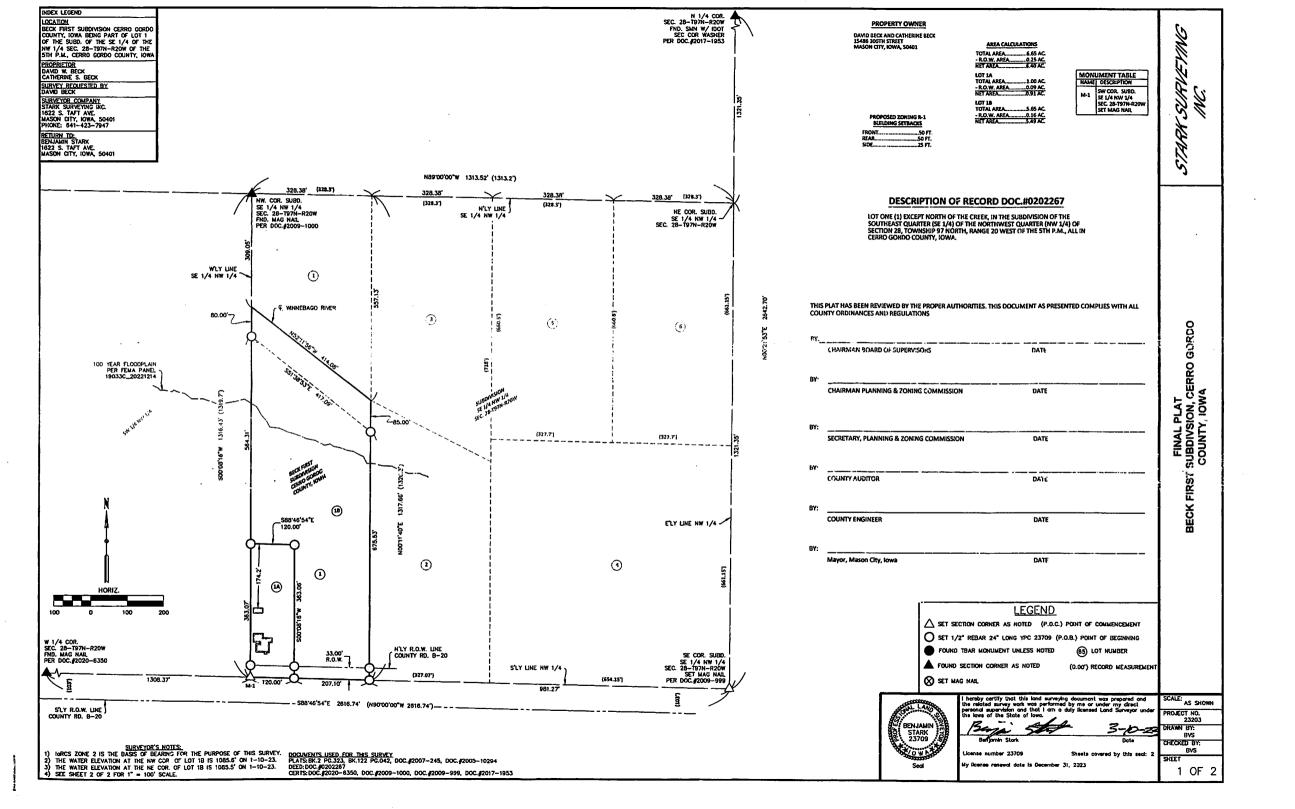
LOT ONE (1) EXCEPT NORTH OF THE CREEK, IN THE SUBDIVISION OF THE SOUTHEAST QUARTER (SE¹/₄) OF THE NORTHWEST QUARTER (NW¹/₄) OF SECTION TWENTY-EIGHT (28), TOWNSHIP NINETY-SEVEN (97) NORTH, RANGE TWENTY (20) WEST OF THE 5TH P.M., ALL IN CERRO GORDO COUNTY, IOWA

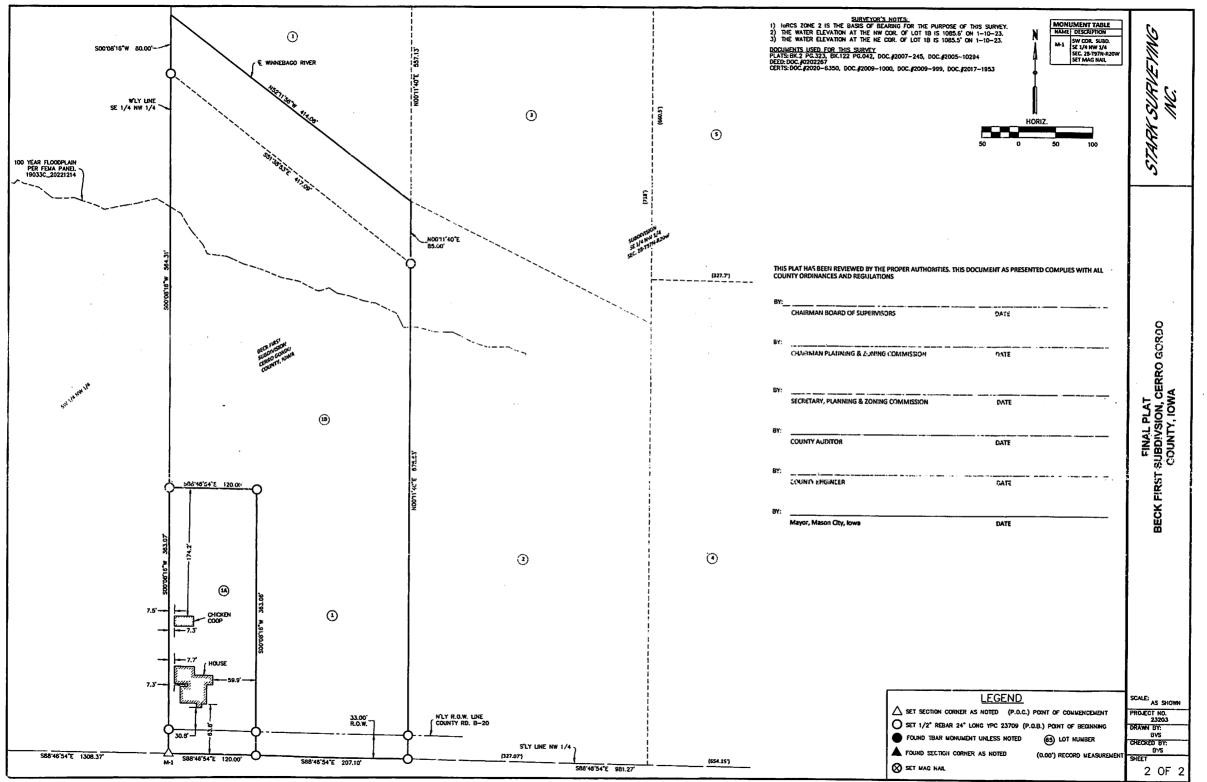
Total area in acres: 6.65		Total number of lots:	2
The present zoning classific	ation is:	Cincle Femily Decidential	
The present zoning classifica		Single Family Residential.	
The proposed use is:	Residentia	l purposes for new Lot 1A.	

This plat is not within two (2) miles of any incorporated city.

X This plat lies within two (2) miles of the incorporated city and/or cities of:

Mason City	y, Iowa		
Signed:	(Owner or Authorized Agent)	Date:	March 14, 2023
Address:	15486 300th Street		
	Mason City, IA 50401		
l (We), D	avid W. Beck and Catherine S. Beck		
hereby auth	6		
Signature of	M CHurine Bee	Date:	March 14, 2023





. .

ِ**م**ے

PreparerJames J. Locher,103 East State Street,Suite 721,Mason City, IA 50401,(641) 423-2432InformationIndividual's NameStreet AddressCityPhone

SPACE ABOVE THIS LINE FOR RECORDER

BECK FIRST SUBDIVISION, CERRO GORDO COUNTY, IOWA

STATE OF IOWA))ss.: COUNTY OF CERRO GORDO)

DEDICATION OF PLAT

KNOW ALL BY THESE PRESENTS:

David W. Beck and Catherine S. Beck, husband and wife, being the proprietors and having interests in real estate situated in Cerro Gordo County, Iowa, described as:

LOT ONE (1) EXCEPT NORTH OF THE CREEK, IN THE SUBDIVISION OF THE SOUTHEAST QUARTER (SE¹/₄) OF THE NORTHWEST QUARTER (NW¹/₄) OF SECTION TWENTY-EIGHT (28), TOWNSHIP NINETY-SEVEN (97) NORTH, RANGE TWENTY (20) WEST OF THE 5TH P.M., ALL IN CERRO GORDO COUNTY, IOWA

hereby acknowledge that they have caused said real estate to be surveyed and platted for purposes of establishing a subdivision to be known as Beck First Subdivision, Cerro Gordo County, Iowa, and state the Plat of said subdivision, which has been prepared with their free consent and in accordance with their desire, is attached hereto.

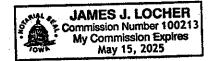
Easement is granted and reserved in favor of the City of Mason City, Iowa, and Cerro Gordo County, Iowa, for the free and uninhibited access to all property in the Subdivision for fire, police and other public safety vehicles and personnel for the customary performance of their respective duties and responsibilities. All property in the Subdivision shall be subject to easements of record as shown on the Plat for the Subdivision.

David

Catherine S

On this 3/24 day of March, 2023, before me, the undersigned, Notary Public in and for the State of Iowa, personally appeared David W. Beck and Catherine S. Beck, husband and wife, to me known to be the identical persons named in and who executed the foregoing instrument and acknowledged that they executed the same as their voluntary act and deed.

2



Notary Public in and for Said State

FINAL PLAT BECK FIRST SUBDIVISION, CERRO GORDO COUNTY, IOWA

SURVEYOR'S CERTIFICATE

I, BENJAMIN V. STARK, A DULY LICENSED LAND SURVEYOR AUTHORIZED TO PRACTICE IN THE STATE OF IOWA, DO HEREBY CERTIFY THAT AT THE INSTANCE AND REQUEST OF DAVID BECK, MASON CITY, IOWA, I SURVEYED THE FOLLOWING DESCRIBED TRACT OF REAL ESTATE LOCATED IN , CLEAR LAKE, IOWA, TO WIT:

LOT ONE (1) EXCEPT NORTH OF THE CREEK, IN THE SUBDIVISION OF THE SOUTHEAST QUARTER (SE 1/4) OF THE NORTHWEST QUARTER (NW 1/4) OF SECTION 28, TOWNSHIP 97 NORTH, RANGE 20 WEST OF THE 5TH P.M., ALL IN CERRO GORDO COUNTY, IOWA.

FOR THE PURPOSE OF SUBDIVIDING AND PLATTING SAID REAL ESTATE, HENCEFORTH TO BE KNOWN AS BECK FIRST SUBDIVISION CERRO GORDO COUNTY, IOWA, THE PLAT OF WHICH IS ATTACHED HERETO AND MADE A PART OF THIS CERTIFICATE; THAT THE SAID REAL ESTATE WAS SURVEYED BY ME IN JANUARY, 2023 AND STAKED OUT AND PLATTED INTO LOTS AS SHOWN ON SAID PLAT; THAT SAID PLAT SETS FORTH THE BOUNDARIES THEREOF, AND THE SIZE AND DIMENSIONS OF THE LOTS IN ACCORDANCE WITH SAID SURVEY; THAT THE CORNERS OF ALL LOTS ARE MARKED OR ARE TO BE MARKED PRIOR TO FEBRUARY, 2023, WITH 1/2" REBAR MONUMENTS AND CAPS BEARING THE NUMBER 23709, AND ALL DIMENSIONS ON SAID PLAT ARE SHOWN IN FEET AND DECIMALS THEREOF.

IN WITNESS WHEREOF I HAVE	HEREUNTO SIGNED MY NAME	AND AFFIXED MY SEAL THIS
IN WITHLESS WITHEREOT THAT		

_____ DAY OF MARCH, 2023.

GUAL LAND GUAL LAND GUAL LAND GUA STARK STARK COW AND STARK
Seal

	I hereby certify that this land surveying document was prepared and the related survey work was performed by me or under my direct personal supervision and that I am a duly licensed Land Surveyor under the laws of the State of Iowa. Burn $3-10-22$				
7	Benjamin Stark	Date			
	License number 23709	Sheets covered by this seal: 1			
	My license renewal date is December	31, 2023			

STARK SURVEYING INC.

SCALE: PROJECT NO.:

SHEET

DRAWN BY:

CHECKED BY:

DATE SURVEYED 1-10-23

AS SHOWN

1 of

23203

BVS

BVS

1

Preparer		103 East State Street,	Suite 721,	Mason City, IA	50401.	(641) 423-2432
Information	Individual's Name	Street Addre	<u>SS</u>	City	· · ·	Phone

SPACE ABOVE THIS LINE FOR RECORDER

CERTIFICATE OF CERRO GORDO, IOWA, TREASURER

I, Nikki Fessler, Cerro Gordo County, Iowa, Treasurer, hereby certify that the

following described real estate constituting Beck First Subdivision, Cerro Gordo County, Iowa,

is free from certified taxes and certified special assessments:

LOT ONE (1) EXCEPT NORTH OF THE CREEK, IN THE SUBDIVISION OF THE SOUTHEAST QUARTER (SE¼) OF THE NORTHWEST QUARTER (NW¼) OF SECTION TWENTY-EIGHT (28), TOWNSHIP NINETY-SEVEN (97) NORTH, RANGE TWENTY (20) WEST OF THE 5TH P.M., ALL IN CERRO GORDO COUNTY, IOWA

(Reference Parcel No. 03-28-177-001-00).

Date: March <u>30</u>, 2023.

Nikki Fessler, Cetro Gordo County Treasurer

Preparer	James J. Locher.	103 East State Street,	Suite 721.	Mason City, IA 50401,	(641) 423-2432
Information	Individual's Name	Street Addre	255	City	Phone

SPACE ABOVE THIS LINE FOR RECORDER

APPROVAL OF SUBDIVISION PLAT CERRO GORDO AUDITOR

RE: BECK FIRST SUBDIVISION, CERRO GORDO COUNTY, IOWA

Pursuant to Iowa Code Sections 354.6(2) and 354.11(e), the Cerro Gordo County Auditor has

reviewed the above subdivision name or title and hereby approves the same.

Date: March $\underline{\mathcal{W}}^{\dagger}$, 2023.

Signed: Cerrol Gord

