

BOINT SET=0

West 1/3 of Government Lot 1 in Section 21, T 96 N, R 22 W of the Jh P.M., Cerro Gordo County, lows. Section 28-96-22, and Lot 12 in R. S. Young's Subdivision of the overimment Lot 1 and Lots 7 and 8 in the NE≱ of the Let asid Lot 10 in S. J. Clausen and R. S. Young's Replat of Lots 15 and 16, Block "D" in S. J. Clausen Replat of Government Lots 1, Z, and 3, in Section 28, T 96 N, R 22 W of the 5th P.M., Cerro Gordo County, Iows, and all of Block "A" in R. S. Young's Replat of a portion of Iows, and all of Block "A" in R. S. Young's Aeplat of a portion of Iows, and all of Block "A" in R. S. Young's Aeplat of a portion of Iows, and all of Block "A" in R. S. Young's Aeplat of a portion of Iows, and all of Block "A" in R. S. Young's Replat of a portion of Iows, and all of Block "A" in R. S. Young's Replat of a portion of Iows, and Iows, SURVEY DESCRIPTION:

. T 96 N, R 22 W of the 5th P.M., Cerro County, lowa. Lot ll in Young's Subdivision of the West 1/3 of Lot 1 in Section

duly registered Land Surveyor under the laws of the State of joue. by me or under my direct personal supervision and that I am a I hereby certify that this map, plat, report or survey was made :NOITADITITABD

йед. L. S. No. 3961 Мау 10, 1974 .A SITICH

MASON CITY, IOWA SOX 1352 PRICE SURVEYING, INC.

F, 17 0000

Tel PappajoHn: M: 952-465-4527 0:421-8000



PETITION TO VACATE PLATTED PUBLIC STREET AND/OR ALLEY

TO THE PLANNING & ZONING COMMISSION AND BOARD OF SUPERVISORS OF CERRO GORDO COUNTY, IOWA:

The undersigned ask that a street and/or alley feet wide, commencing at
and running thence
and running thence
and terminating at
and terminating at
be vacated.
The following information is attached to this petition:
A plat showing the location of the street and/or alley to be vacated.
Filing fee in the amount of \$100. (Check made payable to Cerro Gordo County)
By filing this petition, the undersigned land owner(s) certify and/or agree to the
There are no building encroachments on the street and/or alley to be vacated.
There are building encroachments on the street and/or alley to be vacated, and a detailed survey showing the encroachments is attached.
Public utility easements exist and if the street and/or alley is vacated, we will provide the utility company with a private easement.

Private easements exist and if the street and/or alley is vacated, we will private easement.	provide a
If the street and/or alley is vacated, we understand each of us, along mortgagees, will need to file with the county an instrument of consent and d We understand in order to obtain the "description" a survey will need to showing each individual portion of the street and/or alley to be joined to each adjacent platted lot.	escription.

Owner Signature	Printed Name of Owner	Mailing Address of Owner
Jod Carmen Kartaly	* lod 16 Carmen Kodsh	~ 7410 Laneux Col LNN
X (9001 - CHINAS (10013)	1610 Laneway LNN
tions 1		Maple Grove, MN 55311
1 looking	AQUISTOKE PAPOADIAN	38) Wall enbeat (M. M. M. C. T.
		38) Wyll wheal (DR MAGN (T)
		1
		· Promisino di Appara
	of transport	
		_
PREMIUM INTERNATION INTERNATIO		
		Approximate Ethic Section 2011

PROPRIETOR: CERRO GORDO COUNTY

SURVEY FOR: ARISTOTLE PAPPAJOHN

SURVEYOR: JOSEPH A. SNETHEN, PLS #23133

PREPARED BY CLAPSADDLE-GARBER ASSOCIATES, INC.

& RETURN TO: 511 BANK ST., WEBSTER CITY, IA. 50595 PH: 515-832-1876 FAX: 515-832-1932

WWW.CGACONSULTANTS.COM

LEGAL DESCRIPTIONS:

PARCEL LETTER 'A'

County Auditor's Parcel Letter 'A' located in S. J. Clausen and R. S. Young's Replat of Lots Fifteen (15) and Sixteen (16) in Block "D" in S. J. Clausen's Replat of Government Lots One (1), Two (2) and Three (3), in Section Twenty—eight (28), Township Ninety—six (96) North, Range Twenty—two (22) West of the 5th P.M., all of Block "A" in R.S. Young's Replat of a Portion of Government Lot One (1) and Lots Seven (7) and Eight (8) in the Northeast Quarter of the Northeast Quarter (NE¼ NE¾) of Section Twenty—eight (28), Township Ninety—six (96) North, Range Twenty—two (22) West of the 5th P.M., and Lot Twelve (12) in R. S. Young's Subdivision of the West One—third (₩¾) of Government Lot One (1) in Section Twenty—one (21), Township Ninety—six (96) North, Range Twenty—two (22) West of the 5th P.M.; in Cerro Gordo County, lowa more particularly described as follows:

Beginning at the South Corner of Lot 9 of said S. J. Clausen and R. S. Young's Replat; thence North 39°35'29" East, 15.31 feet along the northeasterly extension of the southeast line of said Lot 9 to the southeasterly extension of the northeast right of way line of a platted 15 feet wide street from said S. J. Clausen and R. S. Young's Replat (also being the southeasterly extension of the southerly line of Lot 10 of said S. J. Clausen and R. S. Young's Replat); thence North 51°30′57" West, 24.46 feet along said southeasterly extension to a southerly extension of the east line of Lot 11 of said R. S. Young's Subdivision of the West One—third of Government Lot One; thence North 00°28′15" West, 14.38 feet along said southerly extension to the Southeast Corner of said Lot 11; thence South 89°51′38" West, 17.92 feet along the south line of said Lot 11 to said northeast right of way line of said platted street; thence North 51°30′57" West, 51.23 feet along said northeast right of way line of said platted street; thence South 42°36′57" East, 98.81 feet to the point of beginning, containing 0.02 acres existing right of way. Subject to easements.

Note: For the purposes of this survey, the south line of Lot 10 of said R. S. Young's Subdivision of the West One—third of Government Lot One was determined to bear South 89°51'38" West using GPS.

PARCEL LETTER 'B'

County Auditor's Parcel Letter 'B' located in S. J. Clausen and R. S. Young's Replat of Lots Fifteen (15) and Sixteen (16) in Block "D" in S. J. Clausen's Replat of Government Lots One (1), Two (2) and Three (3), in Section Twenty—eight (28), Township Ninety—six (96) North, Range Twenty—two (22) West of the 5th P.M., all of Block "A" in R. S. Young's Replat of a Portion of Government Lot One (1) and Lots Seven (7) and Eight (8) in the Northeast Quarter of the Northeast Quarter (NE¼ NE¾) of Section Twenty—eight (28), Township Ninety—six (96) North, Range Twenty—two (22) West of the 5th P.M., and Lot Twelve (12) in R.S. Young's Subdivision of the West One—third (W³) of Government Lot One (1) in Section Twenty—one (21), Township Ninety—six (96) North, Range Twenty—two (22) West of the 5th P.M.; in Cerro Gordo County, lowa more particularly described as follows:

Beginning at the South Corner of Lot 9 of said S. J. Clausen and R. S. Young's Replat; thence North 50°00′22″ West, 59.10 feet along the northeasterly line of said Lot 9; thence North 51°28′52″ West, 68.7 feet more or less along said northeasterly line to a point on the high water line of Clear Lake (said point also being the North Corner of said Lot 9; thence Northeasterly, 13.8 feet more or less along said high water line to the West Corner of Lot 10 of said S. J. Clausen and R. S. Young's Replat; thence South 51°30′57″ East, 30.4 feet more or less along the south line of said Lot 10 (also being the northeast right of way line of a platted 15 feet wide street from said S. J. Clausen and R. S. Young's Replat); thence South 42°36′57″ East, 98.91 feet to the point of beginning, containing 0.03 acres existing right of way more or less. Subject to easements.

Note: For the purposes of this survey, the south line of Lot 10 of said R. S. Young's Subdivision of the West One—third of Government Lot One was determined to bear South 89°51'38" West using GPS.

I hereby certify that this land surveying document was prepared and the related survey work was performed by me or under my direct personal supervision and that I am a duly licensed Professional Land Surveyor under the laws of the State of Iowa.

. Dis veyor under the laws of

Monument Symbols are Orientated to the North
▲ ½"ø Iron Pin
□ 1"ø Iron Axle
1½" O.D. Iron Pipe
, wholi i but wondiffent
* %"ø Yellow Capped Iron Rerod (#3961)

DUPLICATES OF THOSE AVAILABLE IN PUBLIC RECORDS)

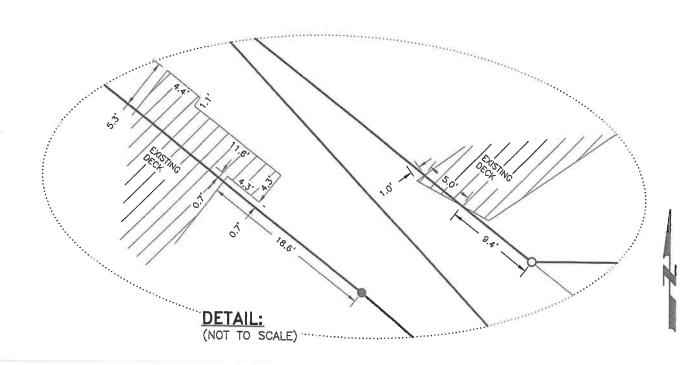
BOB HOLZE FIELD BOOK C3 PAGE 28

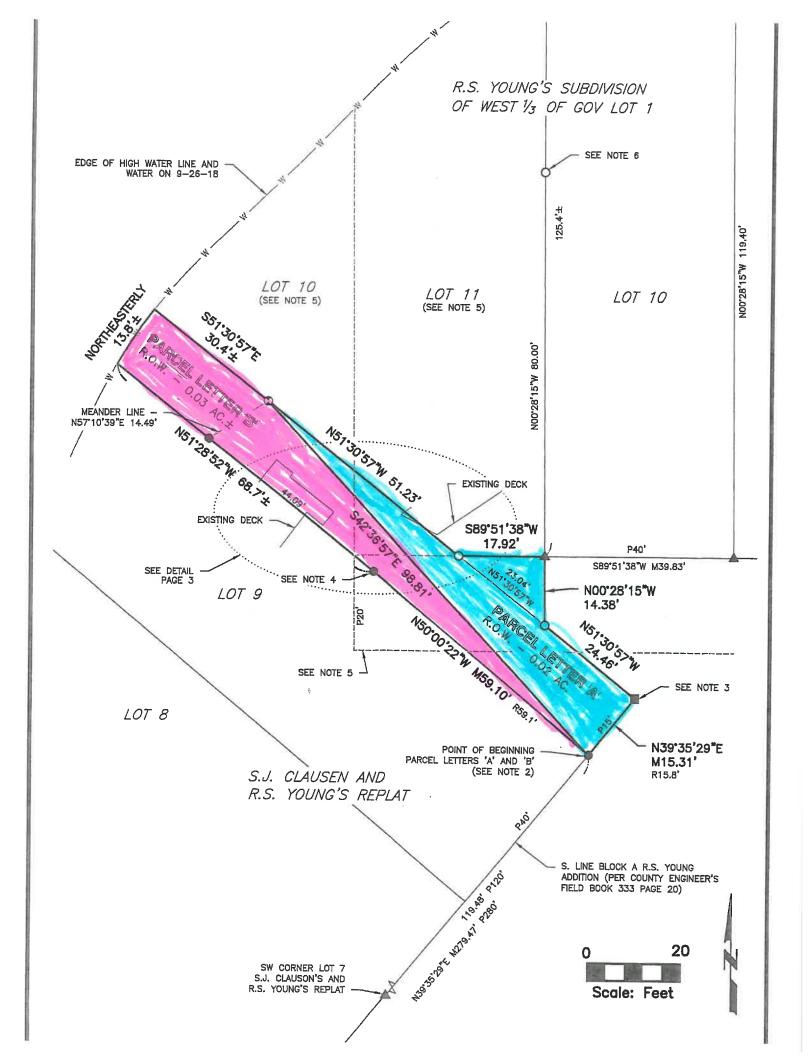
BOB HOLZE MISCELLANEOUS FILE 115 AND 92

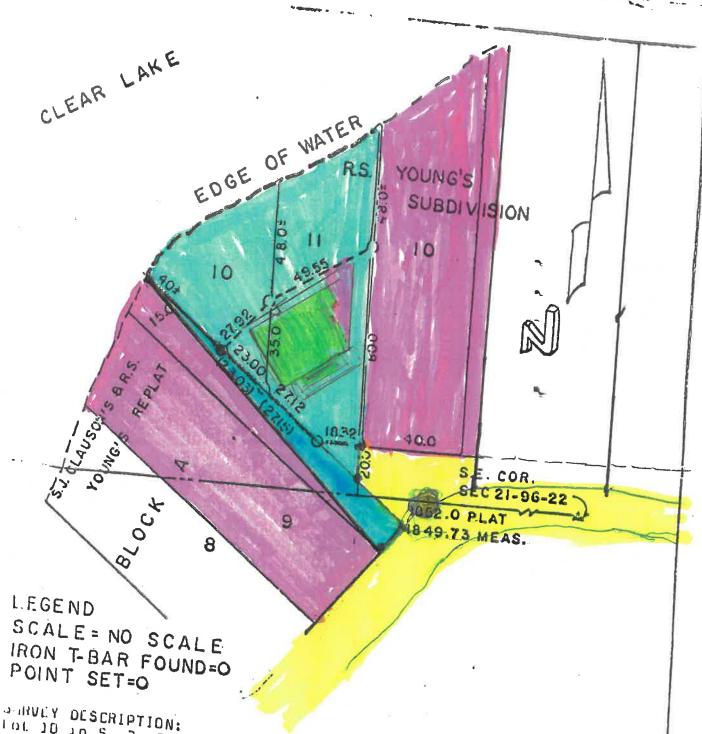
BOB HOLZE PLAT #831A, #842A AND #869

- 2. MONUMENT SHOWN, 0.4' DEEP. SET 1¾" O.D. X 0.6' ALUMINUM CAPPED IRON PIPE (#23133), FLUSH OVER MONUMENT SHOWN.
- 3. MONUMENT SHOWN, 0.8' DEEP. SET ¾"Ø X 0.7' LIGHT BLUE CAPPED IRON REROD (#23133), 0.1' DEEP IN MONUMENT SHOWN.
- 4. MONUMENT SHOWN, 1.4' DEEP. SET 34" X 1.7' LIGHT BLUE CAPPED IRON REROD (#23133), 0.3' EXPOSED ON MONUMENT SHOWN.
- 5. THE ORIGINAL PLATTING OF S.J. CLAUSEN AND R.S. YOUNG'S REPLAT GRAPHICALLY SHOW THAT LOT 10 AND LOT 11 ARE FURTHER EAST AND SOUTH. FIELD MEASUREMENTS AND OTHER HISTORICAL SURVEYS (SEE NOTE 1) SUBSEQUENTLY SHOW AND PROVE THAT SAID PLATTING IS GRAPHICALLY INCORRECT AND THERE IS NO PHYSICAL WAY FOR THE ADDITIONAL LOT SPACE. THE REPLAT DOES NOT CALL OUT THAT LOT 11 OF R.S. YOUNG'S SUBDIVISION IS PART OF THE S.J. CLAUSEN AND R.S. YOUNG'S REPLAT. BOTH COUNTY ENGINEER'S FIELD BOOK 333 PAGES 20-23 AND UNRECORDED BOB HOLZE PLAT #869 PRODUCED A SURVEY IN THE SAME MANOR AS THIS SURVEY. I ATTEMPTED TO RETRACE ALONG THE SECTION LINE RUNNING EAST AND FOUND NO MAJOR ADDITIONAL ERRORS IN THE HISTORICAL SURVEYS AND PLATTING ASIDE FROM THOSE KNOWN AND ACCOUNTED FOR (I.E. THERE BEING THE EXTRA 14'± ON THE EAST SIDE OF LOT 1 OF S.J. CLAUSEN SUBDIVISION OF EAST ½ OF LOT 1). ALSO THERE HAS BEEN LONG STANDING POSSESSION AND OCCUPATION IN LOTS 9 AND 10 OF THE REPLAT AND LOT 11 OF YOUNG'S. IT IS MY OPINION THAT THE ORIGINAL PLATTING OF THE REPLAT WAS GRAPHICALLY DRAWN INCORRECTLY AND THE PHYSICAL LAND NEVER WAS AVAILABLE AND HOW THE LAND IS MONUMENTED, OCCUPIED, AND POSSESSED NOW IS CORRECT.
- 6. FOUND IRON 'T' BAR MONUMENT, 0.5' EXPOSED N84'04'00"E, 3.10' FROM MONUMENT SHOWN AT TRUE CORNER.

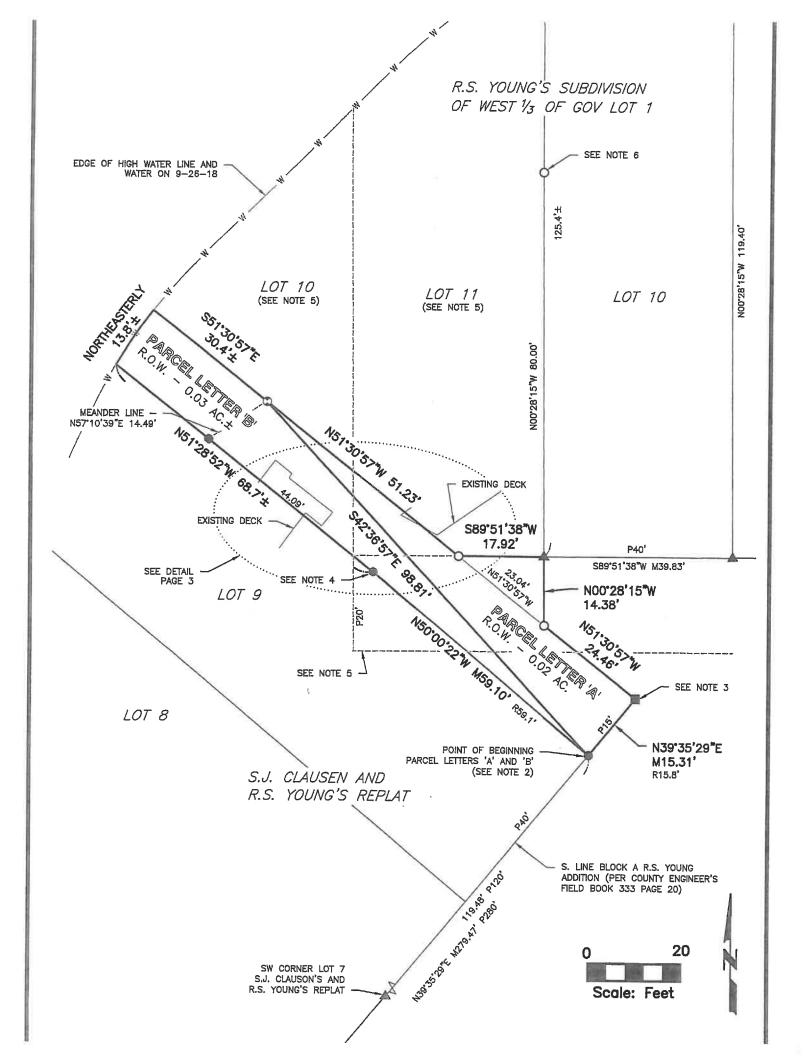








Int 10 in S. J. Clausen and R. S. Young's Replat of Lots 15 and in, diock "D" in S. J. Clausen Replat of Government Lots 1, 7, and 20 m of the 5th 0 m forth Cords (200) The many total and total and total and the sth p.M., Cerro Gordo County, the many total and tota bovulnment Lot 1 and Lots 7 and B in the NET of the NET of said Spection 28-96-22, and Lot 12 in R. S. Young's Subdivision of the West 1/3 of Government Lot 1 in Section 21, 7 96 N, R 22 W of the Til, p.M., Cerro Gordo County, lowa.



SURVEY OF A

LOCATION:

IOWA PARCEL LETTERS 'A' AND 'B' IN S.J. CLAUSEN'S AND R.S. YOUNG'S SUBDIVISION OF THE W/S OF GOV'T LOT 1, BOTH IN SECTIONS 21 & 28, TOWNSHIP 96 NORTH, RANGE 22 WEST IN CERRO GORDO COUNTY, IOWA INDEX LEGEND

CERRO GORDO COUNTY PROPRIETOR:

ARISTOTLE PAPPAJOHN

SNETHEN, PLS #23133 JOSEPH A. SURVEYOR:

CITY, IA. 50595 515-832-1932 ASSOCIATES, INC. CLAPSADDLE—GARBER ASSOCI 511 BANK ST., WEBSTER CIT PH: 515—832—1876 FAX: 51 WWW.CGACONSULTANTS.COM BY 10: PREPARED 8

DESCRIPTIONS LEGAL

PARCEL LETTER 'A'
County Auditor's Parcel Letter 'A' located in S. J. Clausen and R. S. Young's Replat of Lots Fifteen (15) and
Sixteen (16) in Block "D" in S. J. Clausen's Replat of Government Lots One (1), Two (2) and Three (3), in Section
Twenty-eight (28), Township Ninety-six (96) North, Range Twenty-two (22) West of the 5th P.M., all of Block "A" in
R.S. Young's Replat of a Portion of Government Lot One (1) and Lots Seven (7) and Eight (8) in the Northeast
Quarter of the Northeast Quarter (NE¼ NE¼) of Section Twenty-eight (28), Township Ninety-six (96) North, Range
Twenty-two (22) West of the 5th P.M., and Lot Twelve (12) in R. S. Young's Subdivision of the West One-third
(W\$) of Government Lot One (1) in Section Twenty-one (21), Township Ninety-six (96) North, Range Twenty-two
(22) West of the 5th P.M.; in Cerro Gordo County, lowa more particularly described as follows:

Beginning at the South Corner of Lot 9 of said S. J. Clausen and R. S. Young's Replat; thence North 39'35'29" East, 15.31 feet along the northeasterly extension of the southeast line of said Lot 9 to the southeasterly extension of the southeast line of Lot 10 of said S. J. Clausen and R. S. Young's Replat (also being the southeasterly extension of the southerly line of Lot 10 of said S. J. Clausen and R. S. Young's Replat); thence North 51'30'57" West, 24.46 feet along said southeasterly extension to a southerly extension of the east line of Lot 11 of said R. S. Young's Subdivision of the West One—third of Government Lot One; thence North 00'28'15" West, 17.92 feet along said southerly extension to the Southeast Corner of said Lot 11; thence South 89'51'38" West, 17.92 feet along the south line of said Lot 11 to said northeast right of way line of said platted street; thence North 51'30'57" West, 51.23 feet along said northeast right of way line of said platted street; thence South 42'36'57" East, 98.81 feet to the point of beginning, containing 0.02 acres existing right of way. to easements. thence S Subject

Lot 10 of said R. S. Young's Subdivision of the West South 89°51°38" West using GPS. line of L to bear Q. this survey, the south t One was determined Lot οŧ Government the οţ third Note:

ght (8) in the Northeast 3y—six (96) North, Range f the West One—third (W5) Range Twenty—two (22) PARCEL LETTER 'B'
County Auditor's Parcel Letter 'B' located in S. J. Clausen and R. S. Young's Replat of Lots Fifteen (15) and
Sixteen (16) in Block "D" in S. J. Clausen's Replat of Government Lots One (1), Two (2) and Three (3), in Section
Twenty—eight (28), Township Ninety—six (96) North, Range Twenty—two (22) West of the 5th P.M., all of Block "A" in
R. S. Young's Replat of a Portion of Government Lot One (1) and Lots Seven (7) and Eight (8) in the Northeast
Quarter of the Northeast Quarter (NE¼ NE¼) of Section Twenty—eight (28), Township Ninety—six (96) North, Range
Twenty—two (22) West of the 5th P.M., and Lot Tweive (12) in R.S. Young's Subdivision of the West One—third (W\$)
of Government Lot One (1) in Section Twenty—one (21), Township Ninety—six (96) North, Range Twenty—two (22)
West of the 5th P.M.; in Cerro Gordo County, lowa more particularly described as follows:

North 50'00'22" Beginning at the South Corner of Lot 9 of said S. J. Clausen and R. S. Young's Replat; thence North 50'00'2' West, 59.10 feet along the northeasterly line of said Lot 9; thence North 51'28'52" West, 68.7 feet more or Is along said northeasterly line to a point on the high water line of Clear Lake (said point also being the North Corner of said Lot 9; thence Northeasterly, 13.8 feet more or less along said high water line to the West Corner of Said S. J. Clausen and R. S. Young's Replat; thence South 51'30'57" East, 30.4 feet more or les along the south line of said Lot 10 (also being the northeast right of way line of a platted 15 feet wide stre from said S. J. Clausen and R. S. Young's Replat); thence South 42'36'57" East, 98.91 feet to the point of beginning, containing 0.03 acres existing right of way more or less. Subject to easements.

the West of Subdivision GPS. Young's West using For the purposes of this survey, the south line of Lot 10 of said R. ird of Government Lot One was determined to bear South 89*51'38" \ One-third

I hereby certify that this land surveying document was prepared and the related survey work was performed by me or under my direct personal supervision and that I am a duly licensed Professional Land Surveyor under the laws of the State of lows.

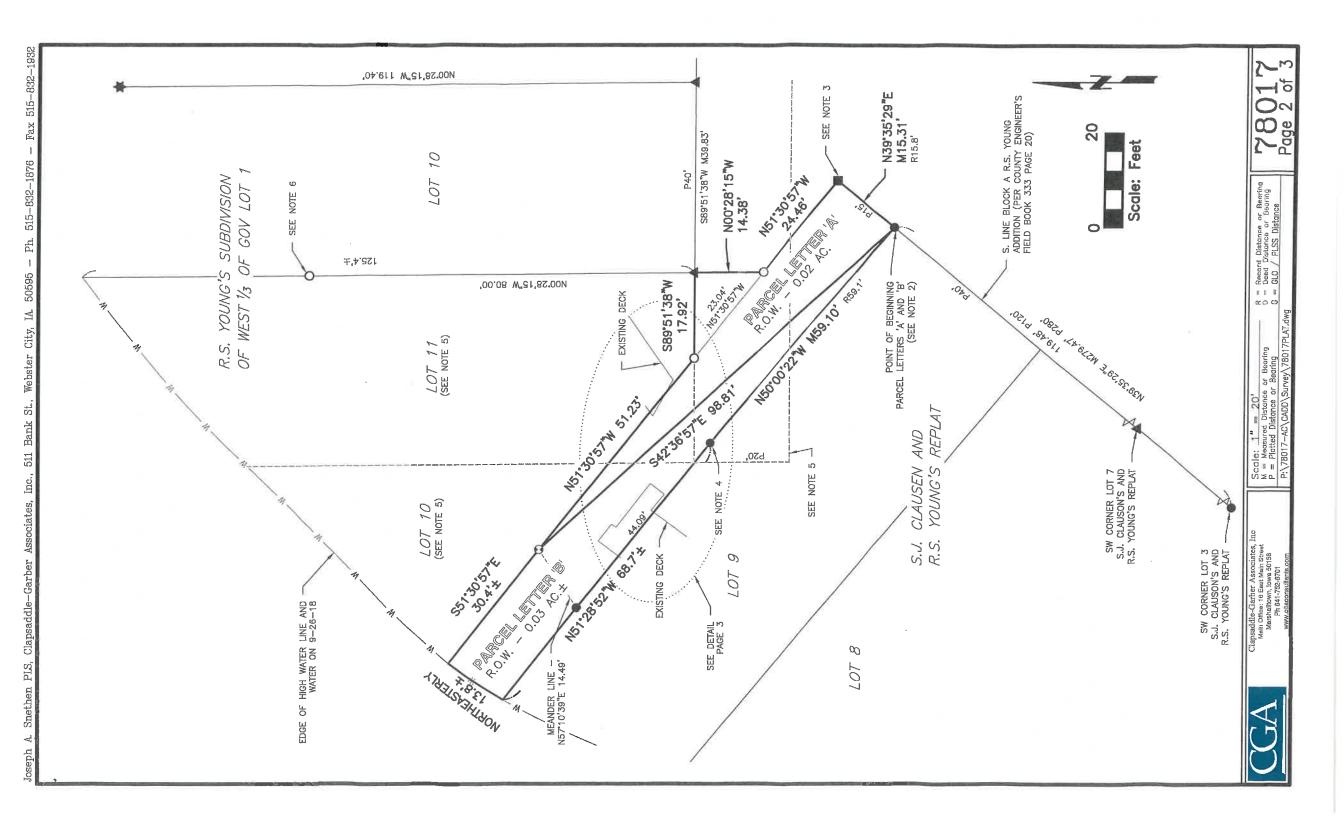
SNETHEN, PLS JOSEPH A.

My license renewal date is December 31, 2018 Pages or sheets covered by this seal: 1, 2, & License number:

Ź	prument	Symbols	dre	Orient	ated to	the l	North
	Ø 1/2Ø	▲ ½"ø Iron Pin					
F	© 	Iron Axle					
ur	11/2"	O.D. Iron	Pipe	0			
Fol	O Iron	T' Bar	Monur	nent			
	Ø%	♣ 56"ø Yellow Capped Iron Rerod (#3961)	appec	d Iron	Rerod	(#396	31)
8	1		İ	1			İ
ļ.	\\\\\\\\\\\\\\\\\\\\\\\\\\\\\\\\\\\\\\	- - - - -	1				
∍S	Rero v	C 74 8 x 2.0 Light Blue Plastic Capped Iron Rerod (#23133)	19ht	Blue	Jastic	Cappe	5
'n	JAN 17 ACIO	D.\ 78017_AA (CAND) C A 70017 \7 A _ C 1087 \- 4	107470	AT A.			



2018 M = Measured Distance or Bearing
R = Record Distance or Bearing
D = Deed Distance or Bearing
C = CLO / PLSS Distance Dote of Survey: Sept. 13, 2 Scale: See Page 2 Field Crew: JM, DP, JS



NOTES

RETRACED: WERE FOLLOWING . THE -23 유성 RVEY, PARTS 333 PAGES r #89-8229 3 PAGES 20 2 PAGES 54 OF THIS SURVEY, I FIELD BOOK 333 F INSTRUMENT #89-BOOK PLAT FIELD E PURPOSES O
ENGINEER'S FI
RECORDER'S I
RECORDER'S FI
RECORDER'S FI COUNTY TINDOO YTNU00

PLAT BOOK COUNTY

208-211 AND 231-233 54-55

THESE RECORDS MAY OR MAY NOT (ITEMS LISTED BELOW ARE FROM PRIVATE INTERNAL CGA RECORDS.)

BUPLICATES OF THOSE AVAILABLE IN PUBLIC RECORDS)

BOB HOLZE FIELD BOOK C3 PAGE 28

BOB HOLZE MISCELLANEOUS FILE 115 AND 92

BOB HOLZE PLAT #831A, #842A AND #869

Я

LIGHT BLUE 0.7 \times %"¢ 0.8' DEEP. SET SHOWN, 0.4' DEEP. SHOWN. MONUMENT MONUMENT m.

OVER

FLUSH

ALUMINUM CAPPED IRON PIPE (#23133),

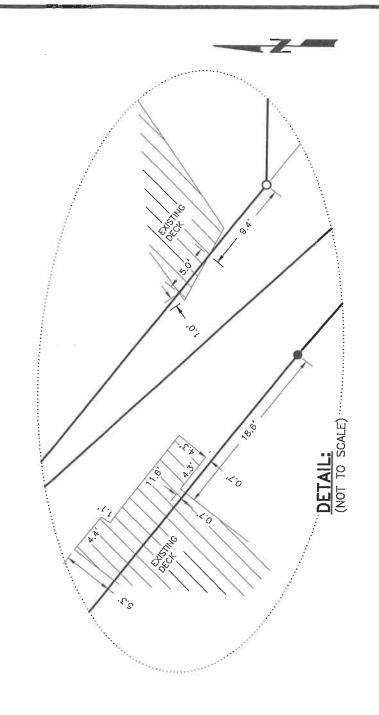
0.6

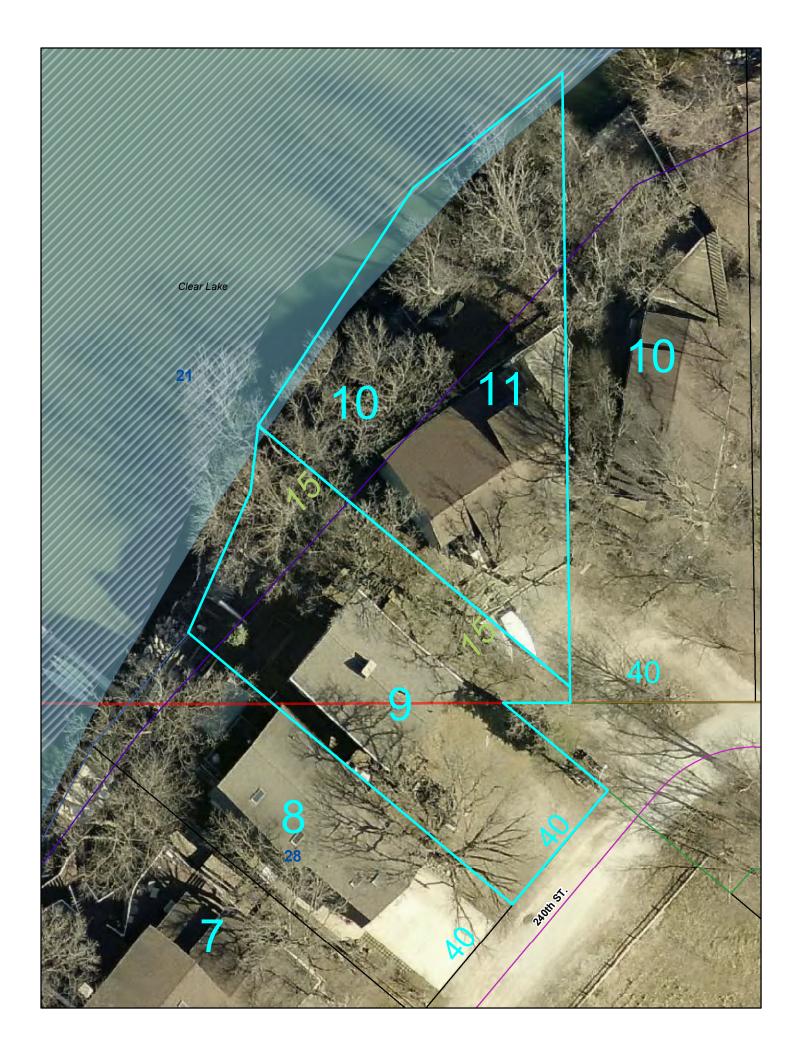
×

SET 1¾" 0.D.

Ŋ

- 0.1' DEEP (#23133),CAPPED IRON REROD SHOWN, SHOWN. MONUMENT MONUMENT
- 8 0.3' EXPOSED LIGHT BLUE CAPPED IRON REROD (#23133), 34"ø × 1.7" SET 1.4 DEEP. SHOWN, SHOWN. MONUMENT MONUMENT 4.
- THE ORIGINAL PLATTING OF S.J. CLAUSEN AND R.S. YOUNG'S REPLAT GRAPHICALLY SHOW IHAI LOI TO AND LOT IN ARE FURTHER EAST AND SOUTH. FIELD MEASUREMENTS AND OTHER HISTORICAL SURVEYS (SEE NOTE 1) SUBSEQUENTLY SHOW AND PROVE THAT SAID PLATTING IS GRAPHICALLY INCORRECT AND THERE IS NO PHYSICAL WAY FOR THE ADDITIONAL LOT SPACE. THE REPLAT DOES NOT CALL OUT THAT LOT 11 OF R.S. YOUNG'S SUBDIVISION IS PART OF THE S.J. CLAUSEN AND R.S. YOUNG'S REPLAT. BOTH COUNTY ENGINEER'S FIELD BOOK 333 PAGES 20–23 AND UNRECORDED BOB HOLZE PLAT #869 PRODUCED A SURVEY IN THE SAME MANOR AS THIS SURVEY. I ATTEMPTED TO RETRACE ALONG THE SECTION LINE RUNNING EAST AND FOUND NO MAJOR ADDITIONAL ERRORS IN THE HISTORICAL SURVEYS AND PLATTING ASIDE FROM THOSE KNOWN AND ACCOUNTED FOR (1.E. THERE BEING THE EXTRA 14'± ON THE EAST SIDE OF LOT 1 OF S.J. CLAUSEN SUBDIVISION OF EAST ½ OF LOT 1). ALSO THERE HAS BEEN LONG STANDING POSSESSION AND OCCUPATION IN LOTS 9 AND 10 OF THE REPLAT AND LOT 11 OF YOUNG'S. IT IS MY OPINION THAT THE ORIGINAL PLATTING OF THE REPLAT WAS GRAPHICALLY DRAWN INCORRECTLY AND THE PHYSICAL LAND NEVER WAS AVAILABLE AND HOW THE LAND IS MONUMENTED, OCCUPIED, AND POSSESSED NOW IS ι'n
 - FOUND IRON 'T' BAR MONUMENT, 0.5' EXPOSED N84'04'00"E, 3.10' FROM MONUMENT SHOWN AT TRUE CORNER. ဖွဲ





Aristotle Pappajohn and Jodi Kortsha Public access between 3660 240th Street and 3656 240th Street Figure 1

Looking northwest along the public access from 240th Street

October 31, 2018, J. Robbins

Figure 2




October 31, 2018, J. Robbins

Figure 3



October 31, 2018, J. Robbins

Figure 4



October 31, 2018, J. Robbins

Figure 5
Looking at the existing rail-ties/deck partially encroaching into the public access



October 31, 2018, J. Robbins

Figure 6
Looking at deck partially encroaching into the public access



October 31, 2018, J. Robbins